

CONTACT INFORMATION

Mining Records Curator Arizona Geological Survey 1520 West Adams St. Phoenix, AZ 85007 602-771-1601 http://www.azgs.az.gov inquiries@azgs.az.gov

The following file is part of the

Arizona Department of Mines and Mineral Resources Mining Collection

ACCESS STATEMENT

These digitized collections are accessible for purposes of education and research. We have indicated what we know about copyright and rights of privacy, publicity, or trademark. Due to the nature of archival collections, we are not always able to identify this information. We are eager to hear from any rights owners, so that we may obtain accurate information. Upon request, we will remove material from public view while we address a rights issue.

CONSTRAINTS STATEMENT

The Arizona Geological Survey does not claim to control all rights for all materials in its collection. These rights include, but are not limited to: copyright, privacy rights, and cultural protection rights. The User hereby assumes all responsibility for obtaining any rights to use the material in excess of "fair use."

The Survey makes no intellectual property claims to the products created by individual authors in the manuscript collections, except when the author deeded those rights to the Survey or when those authors were employed by the State of Arizona and created intellectual products as a function of their official duties. The Survey does maintain property rights to the physical and digital representations of the works.

QUALITY STATEMENT

The Arizona Geological Survey is not responsible for the accuracy of the records, information, or opinions that may be contained in the files. The Survey collects, catalogs, and archives data on mineral properties regardless of its views of the veracity or accuracy of those data.

PRINTED: 04/17/2002

ARIZONA DEPARTMENT OF MINES AND MINERAL RESOURCES AZMILS DATA

PRIMARY NAME: NEVADA PATENTED CLAIM

ALTERNATE NAMES: PATENTED CLAIMS MS 690 PATENTED CLAIMS MS 1843

YAVAPAI COUNTY MILS NUMBER: 1064C

LOCATION: TOWNSHIP 13 N RANGE 1 W SECTION 30 QUARTER S2 LATITUDE: N 34DEG 28MIN 20SEC LONGITUDE: W 112DEG 24MIN 13SEC TOPO MAP NAME: GROOM CREEK - 7.5 MIN

CURRENT STATUS: UNKNOWN

COMMODITY: GOLD

BIBLIOGRAPHY:

BLM MINING DISTRICT SHEET 227 YAVAPAI MAGAZINE JULY 1918 P 2 ADMMR NEVADA PAT. CLAIM FILE CLAIM EXTEND INTO SEC. 31

NEVADA PATENTED CLAIM

REFERENCES

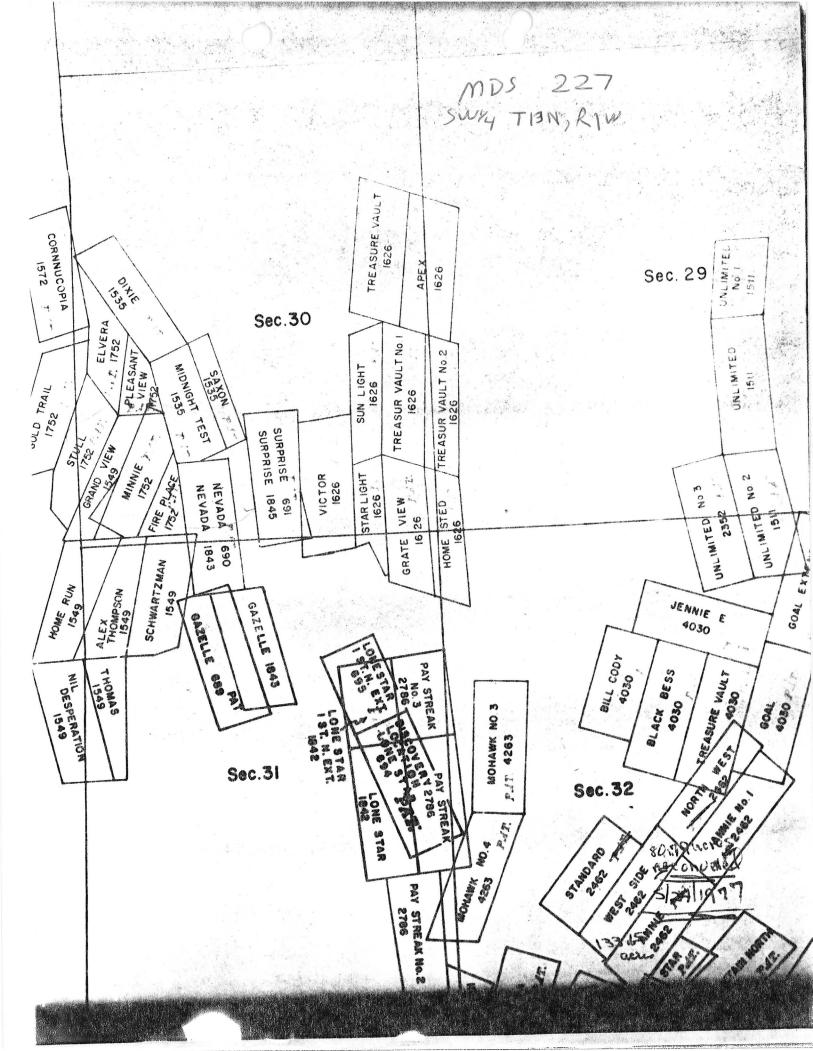
YAVAPAI COUNTY

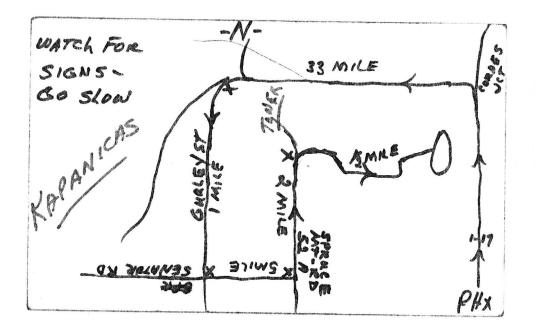
BLM Mining District Sheet 227Yavapai Magazine July 1918 p. 2 (see Midnight Test)MILS Sheet sequence number 0040250906Arizona Mining Journal, December 1917, p. 23

NEVADA PATENTED CLAIM

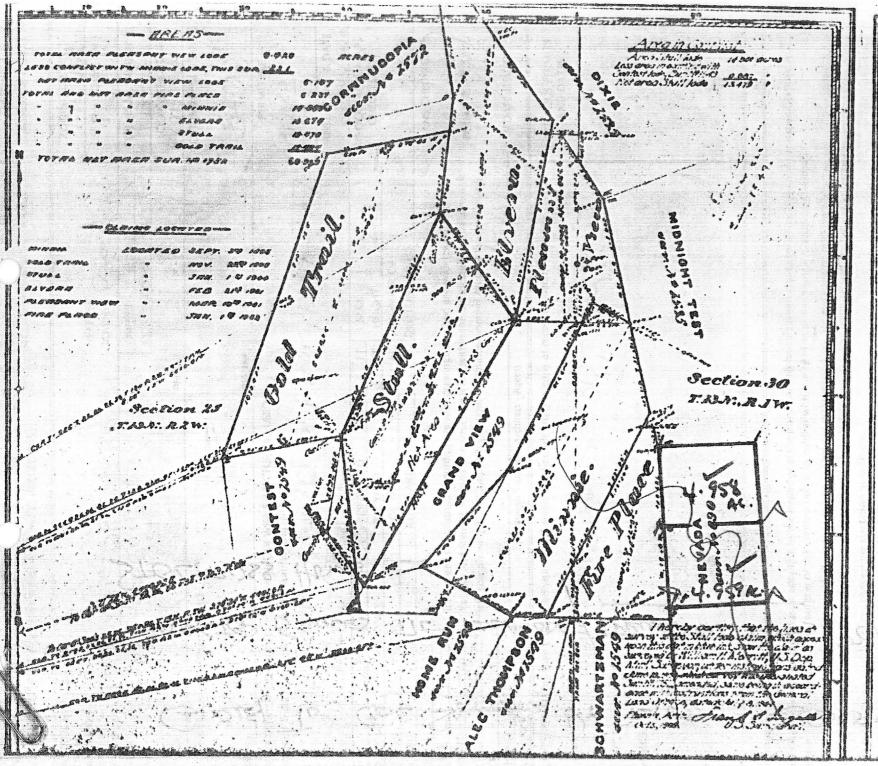
NJN WR 7/9/82: Jim Kapanicas, 1623 W. Belfast, Mesa, Arizona 85201, phone 962-8482 visited and reported he is cleaning out the workings at the Nevada patented claim, Yavapai County. Mr. Kapanicas appears to be more familiar with equipment than with rocks or mines, and realizing this he requested a mine visit. He would like to receive some sampling advice and have the general geology at the Nevada claim explained to him.

NJN WR 7/9/82: Production data was received from the Bureau of Geology and Mineral Technology for the Nevada, Surprise, etc. Claim Group, Yavapai County. Production during 1941-1942 was 64 tons from which 1,640 oz Ag and 75 oz. Au was recovered.

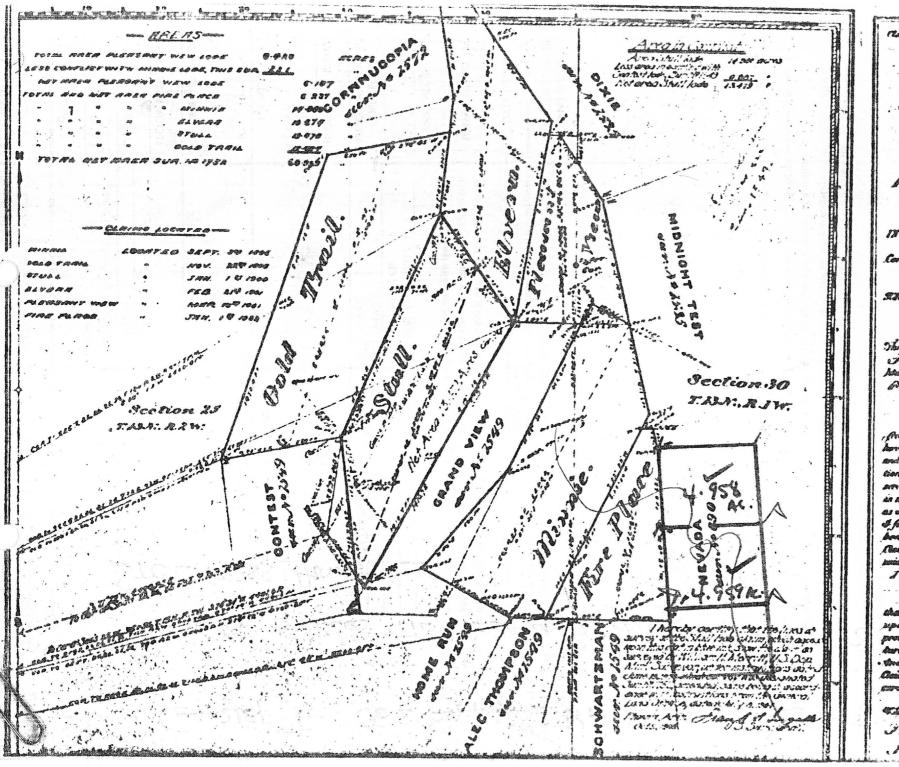




m Jame Kapanica Kapanicas Mesos und cacherine Kapanuas) In S/2 h 1/2 b novada patented claim - 0 He stated it Bf m told him production wat sor on from it claim, sor shops' and an apen ait arem it proputy. Sats J tailings around. stolus's cabin - onright - continue down the fill 's mi - and up chart grade, their property is at top, bio berald & Jome Kapanica Calhun (5/2) p/2 lh clar Bought in 1980 from



Claim Lanated Marred Gener Nº 1732 . St. And LOT'ES Preacutt Land Matrice OF THE CLAIM OF The Beel Noch Moninig Goas KNOWN AB THE MINNIE, GOLD TRAIL. STURE , ELVERA, PLAASAANT MARINA FIRE FLACE. Her san yo m pon . WITTN BOTTON . IN Un ere were corner. Morenner Contining on Area of 65 9.77 . Arres. Anale of . 300 Stort Believen. Violian 19 K STER fan 12-14 100.3 Willier me K. Merville 0 E.S. Beparte Mound Astronomy The Original Middl Koors of the Sarry of the Mining Chains of The Bed Rook Mininey Co. Moren as the MINNIE, OOLD FRAILS STEDEL O BAVIA PLEASAAY VIEW. FIRE PLACE , from which this plat has been made under my direction . here been exemined and approved, and are on file in this Whice and & hordy certify that they famish such an arrande descrip tion of easis Moung Claim as will, if incorporated into a pedardy arre fully to identify the premions, and that and references in mode therein in motorel objects or permanent monomous as will properties and firster but is thereof. I further courts that Here Hundred Walkers growth of Labor Sugar born expended a improvements made upon soid Miring. Claimaby claimant pr cl'3 granting and chas will hoperore condit of 9 whice fits; I turnoral word scent. that the foresion of said improvements is service shown , upon this plas, and that as portion of anid labor or in provinces to ber included in the retinets of orportion Geres spon any adarrations. . And S for the courses that this is preserved plat of said Mering China marke in confermity with paid ariginal field sear of the errupy thereof , and the cause is tweety pyper or pot allow and other . . Mugh N. I rece The or security They allow the should be July 1. sens ! . is a mare



Plain Landad Marriel farmy M. 17.32 Lor 199 Preacult Land Watelet. PI OF THE CLAIM OF The Bed Noch Monining Ga. KHOWN AS THE MINNIR, COLD TRAIL, SPULL . AGVERP. PLAASAANT MAKEN FIRE FLACE. Here ador yo me por . WINTH WSTWER, The ere were CONTY Strogomer. Continung on tres of US 207 . Trees Soale of . 300 stor to the inch. Visionian 14 K STATES Jan 12-14 MADO 0 Willie m. H. Mervill E.S. Depart Manual According The Original Field Koors of the Sarvey of the Mining Chains of The Bed Rook Mining to Adonn of the MINNIE, OOLD FRAILS STRALL & BAVIAR PLEASAAY' VIEW. FIRE PLACE from which this plat has been made under my direction of how been economical and oppored, and are on file in this ettines and & horder rerrige about they parent and an arrange decerrige tion of said Moning Can as will, if incorporated into a pateria, arre fully to identify the providers, and that and references in mode therein to material abjects or permanent mormanents as will propries and firste but sathered. I further certify that Her . Tundred Holliers worsh of labor been born aponded a improvements made upon and Miring. Aumabr claimant 15 it's granters, and that wild toporter and the go Star afts; I lumanel wood sciat. that the loretion of mid improvements is norwith shown , upon this place, and that as portion of anid labor or ins promotion has been included in the restances of expending Aures upon any solar stains. And I forther worker Man Bris is possored plat of soid Bing Claim made in antimonity with said original pick nor of the curvey thereof, and the cause is farrier paper or pet Willinger Ground Office . . Mugh O. & rice Place so ins, Bry & Stores And po Sealer 8. ens) ling 1977500