

#### **CONTACT INFORMATION**

Mining Records Curator Arizona Geological Survey 1520 West Adams St. Phoenix, AZ 85007 602-771-1601 http://www.azgs.az.gov inquiries@azgs.az.gov

The following file is part of the

Arizona Department of Mines and Mineral Resources Mining Collection

#### **ACCESS STATEMENT**

These digitized collections are accessible for purposes of education and research. We have indicated what we know about copyright and rights of privacy, publicity, or trademark. Due to the nature of archival collections, we are not always able to identify this information. We are eager to hear from any rights owners, so that we may obtain accurate information. Upon request, we will remove material from public view while we address a rights issue.

#### **CONSTRAINTS STATEMENT**

The Arizona Geological Survey does not claim to control all rights for all materials in its collection. These rights include, but are not limited to: copyright, privacy rights, and cultural protection rights. The User hereby assumes all responsibility for obtaining any rights to use the material in excess of "fair use."

The Survey makes no intellectual property claims to the products created by individual authors in the manuscript collections, except when the author deeded those rights to the Survey or when those authors were employed by the State of Arizona and created intellectual products as a function of their official duties. The Survey does maintain property rights to the physical and digital representations of the works.

### **QUALITY STATEMENT**

The Arizona Geological Survey is not responsible for the accuracy of the records, information, or opinions that may be contained in the files. The Survey collects, catalogs, and archives data on mineral properties regardless of its views of the veracity or accuracy of those data.

PRINTED: 11/12/2003

### ARIZONA DEPARTMENT OF MINES AND MINERAL RESOURCES AZMILS DATA

PRIMARY NAME: JOLENE GROUP

**ALTERNATE NAMES:** 

CLINE CLAIMS MAZATZAL GROUP

GILA COUNTY MILS NUMBER: 254

LOCATION: TOWNSHIP 5 N RANGE 9 E SECTION 13 QUARTER SE LATITUDE: N 33DEG 46MIN 23SEC LONGITUDE: W 111DEG 22MIN 44SEC

TOPO MAP NAME: BOULDER MTN - 7.5 MIN

CURRENT STATUS: DEVEL DEPOSIT

COMMODITY:

**TUNGSTEN** 

**BIBLIOGRAPHY:** 

ADMMR JOLENE MINE FILE WILSON E B TUNG DEPTS AZ USBM BULL 148 1941 P 31 DALE V B TUNS DEPTS GILA, YAV. & HOHAVE CTYS USGM IC 8078 1961 P 13-17 CLAIMS EXTEND INTO SEC 18-T5N-R10E

# DEPARTMENT OF MINERAL RESOURCES

OWNERS MINE REPORT

Date 6-10-1939

Joe Lena ( ( ( ) Mine

District Brown Mg. District

Location Roosevelt

Former name

Joe Cline Owner

Roosevelt, Arizona. Address

Operator

Address

President

Gen. Mgr.

Mine Supt.

Mill Supt.

Principal Metals Tungsten & scheelite

Men Employed

Production Rate

Mill: Type & Cap.

Power: Amt. & Type

Operations: Present

Operations Planned

Three Number Claims, Title, etc.

pegmatite, porphyry 1/4 mi from 21 Oso Description: Topog. & Geog. Quartz

Mine Workings: Amt. & Condition Assessment only.

Geology & Mineralizatio	n 3% off of 15 ft. le	dge	ilia. Nyona saraba		
	William and the man				
<i>!</i>		••			
Ore: Positive & Probabl	e, Ore Dumps, Tailings 10		sight.	en e	
	:				en e
Mine, Mill Equipment &	ege (d. 1.72. and e. e. gegegé. Flour Sheet				
vinie, wini Equipment &	Tiow bileet				in serje
	eatro 11				en e
Road Conditions, Route	6 miles from road.	-			
	to surgery and the				and the Authorities (
					an an an an an Arganisa sa s
					sees Your Severing a
Water Supply Goo	od.				
					The applicable socials
	•				
Brief History					•
	÷				Brown Transport
Special Problems, Repor	ts Filed Road.				
opeolar i resieme, respe-					
		-			ing. Ngjaran ngangan sa ka
Remarks					
					× .
		្រុំសាក់ <sub>នេះ</sub> ស			A REPORT OF STREET
If property for sale: Pric	e, terms and address to neg	gotiate.	for s	ale.	
	i .				
			er dit situationes.		e Geografia Salvada (1977)

Signed JOE CLINE

Roosevelt, Arizona.

Use additional sheets if necessary.

alexal

### DEPARTMENT OF MINERAL RESOURCES STATE OF ARIZONA OWNERS MINE REPORT

Control of Michael Control

Date 6-10-1939

Mine Joe Lena

District Brown Mg. District

Former name

Owner Joe Cline

Operator

President

Mine Supt.

Principal Metals Tungsten & schoolite

Production Rate

Power: Amt. & Type

Operations: Present

Location Rossevelt

Address Roosevelt, Arizons.

Mars (Mil) Espaparent & Classification

Address

Gen. Mgr.

Mill Supt.

Royal Conditions, North

Men Employed

Mill: Type & Cap.

Water Lerryiy

Stiet History

Operations Planned

Number Claims, Title, etc. Three

e dreiene A

Description: Topog. & Geog.

Quarts permatite, perchyry

with a set tak ytherenia **il** 

Mine Workings: Amt. & Condition

Assessment only.

Coology of Minoralization gap that a				
		* . *		
	$x = \frac{x_1}{x_2} + \frac{x_2}{x_3} + \frac{x_3}{x_3} = 0$			
Over Positive & Probable Over Dumme 7	Г_:!:			On the
Ore: Positive & Probable, Ore Dumps,	ranngs 10	tons in signt.		
			$A_{ij} = A_{ij} + A_{ij} + A_{ij}$	
				ารทำ การการการการการการการการการการการการการก
Mine Mill Faminant & Flag Sheet				
Mine, Mill Equipment & Flow Sheet	4/2			
				10121848
		•		
Road Conditions, Route 6 miles from	on sond		$(1-\Phi)^{-1}(1-\Phi$	Washington Company
Road Conditions, Route 6 miles from	WW #74874			
				er kap hajan <mark>gan keut</mark>
W/ S				- 4 (T. A. Sold) (Selection)
Water Supply Good.				
		·		Armanas Silva katalangan kal
				- 10 - 10 - 10 - 10 - 10 - 10 - 10 - 10
Brief History				
Diei History			3	
				e kontroller og kontroller i skriver byt.
	Andrew Communication of the Co			
Special Problems, Reports Filed ROSS				
, , , , , , , , , , , , , , , , , , , ,				
				and the second of the second s
	. I			
Remarks				
		1.A		
	• .		in the second femal	en e
If property for sale: Price, terms and add	dress to nego	tiate. for	selo.	
•				
			organismos de la companya della companya della companya de la companya della comp	
	1 10			

Use additional sheets if necessary.

JOE CLIME

Roosevelt, Arlsons.

# DEPARTMENT OF MINERAL RESOURCES

OWNERS MINE REPORT

				F.,	
Mine	Jone	Ten	Commission of the second	1 4	
VIIIIC		1,	ma Da	stuck	*?
Distri	ct 13/2/19	and the second	ALC.	to the season of the season of the	

Former name

Operator

Address

President

Gen. Mgr.

Mine Supt.

Mill Supt.

arr 4 scheelete

Men Employed

Production Rate

Mill: Type & Cap.

Power: Amt. & Type

Operations: Present

Operations Planned

Number Claims, Title, etc.


Description: Topog. & Geog. Justy Pagmalila Rophing

Mine Workings: Amt. & Condition

monstrant early

- American Control of the Control of		Boffin To	· .		
Lang man Ma	egut				
Ore: Positive & Probable, C	Fre Dumps, I ailings	# 1 m			
		. W			
Mine, Mill Equipment & Flo	w Sheet	- <sup>48</sup>			
	en e				
				0	
Road Conditions, Route	were and	June Court	an Videoria	Marian	
•					
		42. · · · · · · · · · · · · · · · · · · ·			** :
Water Supply					7115
					?
Brief History	•				
					4 : 3
•					
Special Problems, Reports 1	Filed Rock	X.			
				. (1)	*95 ·
Remarks					
	<i>)</i>			•	
If property for sale: Price, t	erms and address to	negotiate.	Short wheath	1	
in property for caret raise, t				and the control	

Use additional sheets if necessary. Robbits All All



MRS. ELLA LEE OWENS owns MAZATZAL formerly JOLENE and CLINE - 1958

Sec. 13, R. 9 E. 7.

as per USBM "U" File Gila County Part III.

Sec. 13, R. 9 E. T. 5 N. Sec. 18, R. 10E. T. 5 N.

S.C. 8078 p.13

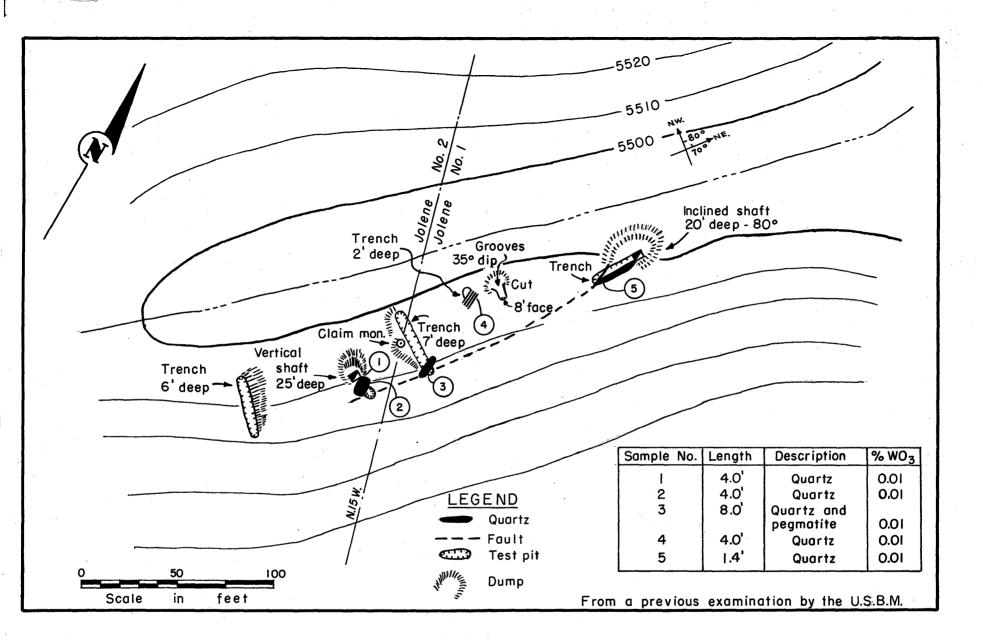


Figure II. Transit-stadia survey - Jolene Tungsten, Gila County, Ariz.

709,11

Reference

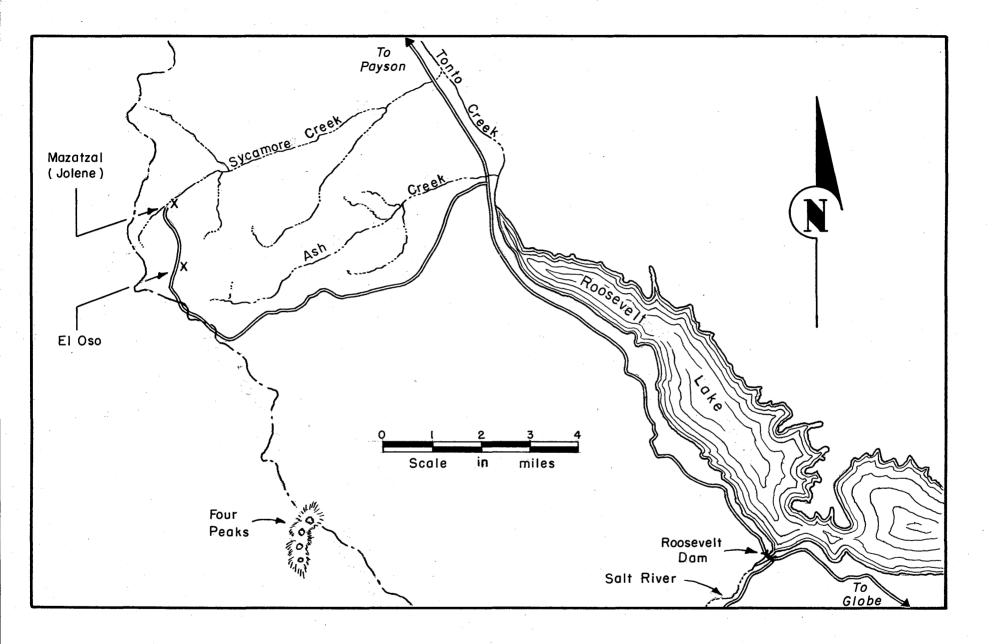


Figure 5. Location map of Mazatzal tungsten district, Gila County, Ariz.