

CONTACT INFORMATION

Mining Records Curator Arizona Geological Survey 1520 West Adams St. Phoenix, AZ 85007 602-771-1601 http://www.azgs.az.gov inquiries@azgs.az.gov

The following file is part of the

Arizona Department of Mines and Mineral Resources Mining Collection

ACCESS STATEMENT

These digitized collections are accessible for purposes of education and research. We have indicated what we know about copyright and rights of privacy, publicity, or trademark. Due to the nature of archival collections, we are not always able to identify this information. We are eager to hear from any rights owners, so that we may obtain accurate information. Upon request, we will remove material from public view while we address a rights issue.

CONSTRAINTS STATEMENT

The Arizona Geological Survey does not claim to control all rights for all materials in its collection. These rights include, but are not limited to: copyright, privacy rights, and cultural protection rights. The User hereby assumes all responsibility for obtaining any rights to use the material in excess of "fair use."

The Survey makes no intellectual property claims to the products created by individual authors in the manuscript collections, except when the author deeded those rights to the Survey or when those authors were employed by the State of Arizona and created intellectual products as a function of their official duties. The Survey does maintain property rights to the physical and digital representations of the works.

QUALITY STATEMENT

The Arizona Geological Survey is not responsible for the accuracy of the records, information, or opinions that may be contained in the files. The Survey collects, catalogs, and archives data on mineral properties regardless of its views of the veracity or accuracy of those data.

ARIZONA DEPARTMENT OF MINES AND MINERAL RESOURCES FILE DATA

PRIMARY NAME: COPPER STANDARD

ALTERNATE NAMES:

CROWN
ESPERANZA
SUMMIT
COW BOY
BLACK CRATOR

LOSS BROS. CLAIMS

STANDARD COPPER CO.OF AZ GROUP

ST. LOUIS CLAIM CHICAGO CLAIM

PINAL COUNTY MILS NUMBER: 658

LOCATION: TOWNSHIP 8 S RANGE 5 E SECTION 25 QUARTER W2 LATITUDE: N 32DEG 42MIN 20SEC LONGITUDE: W 111DEG 47MIN 49SEC

TOPO MAP NAME: SILVER REEF MTS - 15 MIN

CURRENT STATUS: PAST PRODUCER

COMMODITY:

COPPER SILVER

BIBLIOGRAPHY:

ADMMR COPPER STANDARD FILE

BLM MINING DISTRICT SHEET 561 MS 1698

ADDITIONAL WORKINGS SECTION 24

JULY, 1958

STANDARD GROUP

PINAL COUNTY

Mr. Wm. Hassard states that the DIE COPPER CORP.
516 Goodrich Bldg., Phoenix, has 7 patented
claims, 12 mi. SW of Casa Grande (known as
STANDARD GROUP., Survey 1698)

Pres. - Wm. Hassard, 515 W. Lewis, Phoenix V.Pres.-George E. Harlan, 4129 N. 16th St. Fhoenix Secy. - E. A. Borge, 1203 N. 1st St., " Treas.- Alfred J. Babineau, 3718 W. Latham, " Standard Meining Co.

Standard Meining

Exper14 Miles Sof Gara Grande

System Morning - Ph.

Palentinos Claims

Tomphy for Rayers

Van application hing

Aufstud for Morning

My A. L. Flagg

ARIZONA DEPARTMENT OF MINERAL RESOURCES MINERAL BUILDING, FAIRGROUNDS PHOENIX, ARIZONA

RECEIVED

AND 1.0 1958

DEFT. MITTER BETTINGES

ENGLISH ARIZONA

August 7, 1958

To the Owner or Operator of the Arizona Mining Property named below:

Standard Group (Pinal	County)	copper	
(Property)		(ore)	

We have an old listing of the above property which we would like to have brought up to date.

Please fill out the enclosed Mine Owner's Report form with as complete detail as possible and attach copies of reports, maps, assay returns, shipment returns or other data which you have not sent us before and which might interest a prospective buyer in looking at the property.

Frank P. Knight

FRANK P. KNIGHT, Director.

Enc: Mine Owner's Report

ld about ten year B. Mat'z

STATE OF ARIZONA

DEPARTMENT OF MINERAL RESOURCES

MINERAL BUILDING, FAIRGROUNDS PHOENIX, ARIZONA



May 9, 1960

To:

Mr. Frank P. Knight, Director

From:

Travis P. Lane, Field Engineer

Subject:

Weekly Report for week ending May 7, 1960.

(6)

Monday:

3 phone calls

Robert Langguth visited the office concerning iron deposits.

1 report

Office detail

(D)

UП

Tuesday: 4 phone calls, including one regarding an old defunct property, another re availability of geological maps, and another re tin deposits and prices - world and domestic. Also W.H. Black, 415 Amherst Drive NE, Albuquerque, New Mexico, re U308 in Arizona, and re the Standard group of 7 patented claims (immediately) east of the Silver Reef mine. He advised that he and his associates (which includes R. W. Gray) have recently optioned the claims from the owner and have employed Ken Gerard as consulting engineer. He also said that Walter Zabriskie, Chief Geologist of Three States Natural Gas Company would fly to Phoenix to gather information for his company re the U308 area centered around the Anderson (Uraniumaire) deposit west of Wickenburg.

MEMO

December 2, 1960

'STANDARD GROUP

Travis P. Lane

According to Ken Garard who made a recent examination of the property the owner is as follows:

J.A. Barnhard

1912 W. Holly

Phoenix

Phone 3-3683

at Storall is now operating the groy. Feeling operation.

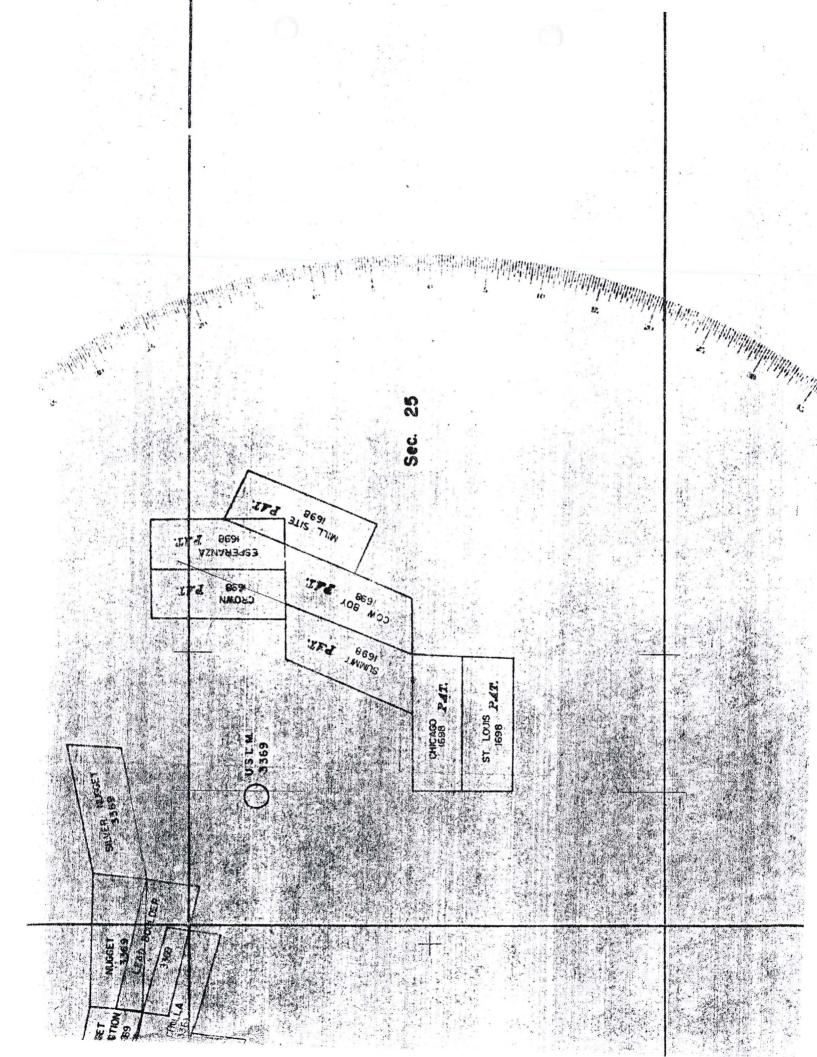
U. S. Mineral Survey office advises that
M.S. 1698 for 7 claims is almost wholly
within Sec. 25, T. 8 S., R. 5 E. Parts
of the Drown and Experanza claims are in Sec.
24, T. 8 S., R. 5 E.

5-10-60 1p









Inspiration Consolinated Copper Company

Inspiration, Arizona

July 16, 1962

Mr. J. A. Barnhard 1912 West Holly Phoenix, Arizona

Dear Mr. Barnhard:

The assay results of the samples which I took from your Esperanza Mine claims, Silver Reef Mining District, Pinal County, Arizona, on January 25, 1962, are as follows:

#4140 - Tr. Au, 0.36 oz. Ag, 1.50% Cu, 58.0% SiOp. Sample of the main dump of a shaft 100 feet on the Esperanza claim.

#41405 - Tr. Au, 0.84 oz. Ag, 3.0 % Cu, 67.4% 5102. A chipped sample across a breccia-copper vein near the shaft on the Cowboy Claim.

#41406 - Tr. Au, 1.32 oz. Ag, 2.40% Cu, 54.5% Sim. Sample from dump of small working for copper-gold about 1/2 mile north of the Esperanza Shaft and on top of a ridge.

#1407 - Tr. Au, 1.78 oz. Ag, 0.20% Pb, 0.30% Zn, 0.60% Cu, 53.0% CaO.

Sample from picked muck pile of calcite and siderite on top of hill about 1/2 mile north of the Esperanza Shaft.

Your property isn't the type of prospect we are seeking at this time. However, it has potential as a source of silica ore for a smelter. As you can note, the silica content is a little low for the ore to be classed as siliceous ore, but I think almost any smelter would seriously do sider it.

Incertainly do appreciate your taking me to the property, and your cooperation in this matter.

Please find enclosed the Mineral Survey lat that you so kindly loaned to me. This material was originally mailed February 19, 1962, but returned for incorrect address. Please excuse the delay.

Sincerely yours,

ich W. Olivetist

High W. Olmstead

Mining Geologist

HWO: Lvs locure = l

STATE OF ARIZONA

DEPARTMENT OF MINERAL RESOURCES

MINERAL BUILDING, FAIRGROUNDS
PHOENIX, ARIZONA



December 2, 1960

MEMO

To: Al Stovall

STANDARD GROUP

Location: 14 miles south of Casa Grande, (and a short distance east of the Silver Reef mine).

Property: 7 patented claims

Owner: J. A. Barnhard, 1912 W. Holly St., Phoenix. Phone AL 3-3683
Our files contain a report by Arthur Flagg. He did some sampling and lists his 21 samples, and he attaches sketches showing the location of most of them. They are cut samples and the assays range from a low of 0.75% Cu to a high of 5.35% Cu with an average of about 2½% (by visual scanning of the list). All the samples are in the upper workings of the mine.

Geo. Dillard told me he took a 50' (length) level sample which appeared to confirm the above average grade. He also took a dump sample which, as I recollect, ran around 2.5% Cu. He no doubt gave you firmer figures when you visited the mine with him recently. From what he told me I judge that if the dump and the material between the surface and the 100' level proves amenable to leaching a profitable small deal might be worked out here; as for the rest of the mine ???

Travis P. Lane

Xat 2.35 Dung 2.75 27 3 to 400 et ...

COPY

LOUIS E. REBER, Jr.

COPY

MINING GEOLOGIST.

COPY

Bisbee, Ariz. April 10, 1955.

Mr. Ira W. Wagnon Casa Grande, Ariz.

Dear Ira:

*

I do not believe that there is any question that the Standard Mine and the surrounding area merit further investigation and that the information so far available points to extremely interesting possibilities.

Interest in the property depends very largely on the belief that the showings in the Esperenza workings suggest a volume of material that can be worked profitably with a small leaching plant. Unless there is an unsuspected joker in the test results and estimates supplied by Mr. Harlan, it would appear fairly certain that 100,000 tons of this material with an average copper content of no more than two (2%) per cent should suffice to justify a 100 ton treatment plant and form the basis of a profitable operation.

This would make it a fair bet that the showings merit further de- velopement even though the sample results now available are deemed-somewhat unreliable.

However, it should be entirely feasable and desirable to play safe and keep commitments to a minimum until the results of a more complete and accurate sampling of the underground workings are available. It is understood that some expense may be required to maintain control of the Standard group of patented claims. Aside from this, the first step should be limited to the cost of actual sampling and the assaying of the Esperenza workings. Any serious construction of a pilot mill must await the results of the sampling and further level-opement of the ore body.

Once it is proven that the material in the Esperenza claim can be worked profitably, the chance for the discovery of similar material elsewhere in the area may be deemed of great importance.

Very sincerely,

Louis E. Reber, Jr.
Louis E. Reber, Jr.

STANDARD GROUP

The Standard Group of claims in the Papago Indian Reservation near Chuichu which are now under lease by Powdered Metals Corp., have been in the process of further geological study and sampling to test and verify the ore reserves. Powdered Metals has announced its intention of building a \$4,000,000 processing plant to open within the year, using the Harlan electrolytic process to treat ores from this mine.

CLH	Quarterly	Report	4/1968	
			,	

MG WR 12/17/82: Mr. Sherwood Owens states that his report, dated 8/8/50 on file with the Department, referring to the Copper Stand Mine is probably referring to the Copper Standard Mine (MILS 658, Pinal County.)

NJN WR 11/22/85: Hale Tognoni (c) visited and reported that he is doing a report and evaluation of the Standard Group (f) Pinal County for a client. The client is owner of the property and is considerting donating the 7 patented mining claims to the Papago Indian Tribe. The property is surrounded by the Papago Indian Reservation.

RRB WR 1/3/86: Visited the Copper Standard Mine (Standard Group - file) on the Papago Reservation, Pinal County. There are several workings and at least one deep shaft. The Shaft is sunk on a breccia zone about 50 feet wide with extensive copper oxide mineralization filling the cracks. Chrysocolla and malachite are the predominant minerals. There is a large building with good steel frame and roof but no walls on a concrete slab. Scotty Farmer was on the property harvesting saguaros and said that he understood that the property was to be donated to the Papago Tribe. He said that federal government surveyors were out to locate the boundaries of the claims.

DEPARTMENT OF MINERAL RESOURCES

STATE OF ARIZONA FIELD ENGINEERS REPORT

Mine Standard Group

Date September 4, 1968

District

Silver Reef, Pinal County

Engineer K.N. Garard

Subject:

Examination of Powdered Metals Corporation Standard Group located in the

Silver Reef Range.

Toured the entire suggested production area with the foreman. I understand Mr. Pennybaker is being used to plan and lay out the drilling and exploration program, therefore I consider that they are represented by a competent geologist and that Mr. Pennybaker, no doubt, has some theory to warrant present work.

I understand from the foreman that he was quite disappointed in the results of the drilling and stated as of to date they have not encountered any deposition of consequence. The present pit operation will be an area from approximately 500 ft. by 700 ft. and drilled to a depth of approximately 5 ft. Generally speaking the country rock is rhyolite with practically no intrusives, thereby eliminating the possibility of consequential copper depositions.

They were waiting for the Sundt Construction Company and their dozer to clean out the pit and at that time they will drill additional depth to determine the possibility of sulphide ore body at the permanent water table.

From all outward appearances the Powdered Metals Company are going to be considerably short in production and will have to locate additional potential reserves to operate their plant.

Arrived at Standard Metals - gate locked - walked into camp. The watchman, Don Scott escorted me to the main portal. The leaching pit (Earthen) is approximately 800 ft. long and 500 ft. wide, 10 ft. deep. Did not see any leaching equipment, milling or mining machinery. The watchman said Mr. Hatcher was coming out Saturday or Sunday Jan 25, 26th.

GBG WR 1/24/69

Standard Copper, Silver Reef Dist. - appears dead. GWI Note 1/19/70

STATE OF ARIZONA FIELD ENGINEERS REPORT

Mine 'STANDARD MINE

Date

1/20/65

District

SILVER REEF MOUNTAINS, PINAL COUNTY

Engineer

Lewis A. Smith

Subject:

MINE VISIT and CONFERENCE with Joe Barnhart and George Freeman, in Casa Grande 1/20/65

Note; No one was at the mine at the time of visit.

PROPERTY: 7 Claims.

OWNER: J. A. (Joe) Barnhard, 1912 W. Holly Street, Phoenix (253-3683)

LESSEE: 'Charles Neil Holder, 5901 W. Flower, Phoenix (278-7987)

WORK: Esparanca Shaft 100' deep (all oxide ore) with drifts, in two directions. On the Cowboy claim, 1000 or so, feet NW of the shaft, a cut shows considerable oxidized copper staining along a narrow fracture. This mine was tested by Al. Stovall (who found that reserves were small and alumina high) so did not go ahead with it).

Note: Mr. Barnhard stated that he had reports on the property that we could see, but that Holder had them. A later telephone conference with Holder was held and he said that he will bring the reports in and discuss leaching with us.

LAS WR 3/12/65

*

J. A. Barnhard brought in a suite of specimens and a shipment by Charles Holder from the Standard Mine. (Charles Holder, Lessee) This was sorted from the open cut made by Al Stoval some time ago. It amounted to 12.2 tons that ran 3.35 percent copper, 0.64 oz. silver, 0.003 oz gold to the ton, 14.8 percent alumina, and 57.2 percent silica. The shipment netted only \$30. Following this, Holder withdrew from the lease. Barnhard owns the seven claims.

INDUCED POLARIZATION SURVEY

BARNHARD PROSPECT, SILVER REEF MINING DISTRICT Pinal County, Arizona

for

C. C. HUSTON & ASSOCIATES Toronto, Ontario, Canada

January 1964

by

HEINRICHS GEOEXPLORATION COMPANY P. O. Box 5671 Tucson, Arizona

INTRODUCTION

On January 27 and 28, 1964, at the request of Mr. George S. Disler of C. C. Huston & Associates, Heinrichs Geoexploration Company completed an induced polarization survey on the Barnhard Prospect in the Silver Reef Mountains in Pinal County, Arizona. This survey consisted of two spreads of 500-foot dipole spaced lines, giving a total of 11,500 feet of line surveyed and 6,500 feet of plotted data.

The data was obtained by the dual frequency mode induced polarization method with a dipole-dipole electrode configuration. A plan overlay of claim plat showing the line locations and two sectional data sheets are included.

Personnel involved were Chris S. Ludwig, geophysicist, and F. F. Hanly and R. Palmer, technical assistants.

CONCLUSIONS AND RECOMMENDATIONS

- No indication of pervasive, porphyry-type sulfide mineralization was encountered in the vicinity of either line down to a depth of about 750 feet.
- 2. As there are good oxide copper surface exposures, it is quite possible that either the primary sulfide source (if present) was too deep, or was too narrow and weakly mineralized -- or both -- to have been detected with 500-foot dipole spacing.

- 4. Otherwise, unless deep drilling down the smaller exposed vein-like structures is considered, it is recommended that the property be dropped.

INTERPRETATION

Line 1: Only background-magnitude frequency effects and metallic conduction factors were noticed on this line.

Resistivities indicate a near vertical higher conductivity dike-like zone between $0.0^{\rm N}/{\rm S}$ and $0.5{\rm S}$. A near vertical contact appears around 1.5N separating the better conducting rocks to the south from the poorer conductors to the north.

Line 2: Again, only background induced polarization effects were noted.

Resistivities indicate a high resistivity zone around 1.55W, possibly a dike. Northeast of this zone, resistivities gradually attenuate, possibly from deepening alluvium.

Respectfully submitted,

HEINRICHS GEOEXPLORATION COMPANY

Chris S. Ludwig Chris S. Ludwig Geophysicist

Approved By:

Walter E. Heinrichs, Jr 4 President and General Manager

January 30, 1964 P. O. Box 5671 Tucson, Arizona 85703

BASIS OF I. P. METHOD

The induced polarization nethod is based on several related electrical properties such as overvoltage, atc., of sulfide or similar metallic lustred particles, especially those of iron, copper, lead, etc. Such particles readd to electrical currents somewhat in the manner of miniature alectrical capacitors. a relatively non-conducting rook mass containing sulfide particles will "polarize" and offer a lower 'impedence" to an albernating current than its equivalent registance to a direct current. Hence when a so called 'direct current' pulse is applied across a pair of current electrodes in the vicinity of a disseminated sulfide body a certain type of polarization will occur and the pohential drop between two potential electrodes some given distance trouthe current electrodes will be greater than when a relatival taster pulse or "alternating current" is applied to the first two alectrodes. These effects may be measured by relating to lime, frequency or by actually observing or recording the pulse decay character.

This property of Induced Polarization is not entirely unique to sulfide particles, but with sufficient geological knowledge and/or type and amount of data, anomalism due to sulfides can be normally interpreted apart from that possibly due to graphite, magnetite, clay particles, etc.

PROCEDURE AND INTERPRETATION USED

For routine reconnaissance work, we prefer and use the frequency system and most commonly compare 0.05 and 3.0 cycles per second respectively, our so mailed "D. C." and "A. C." modes. However, other frequencies are available and are occassionally used when needed.

In our standard field practice, five equally spaced co-linear current electrodes are set and observations are made in accordance with a symetrical dipole-dipole or Eltran electrode configuration procedure. Distance between the receiver or potential electrodes is kept equal to the distance between each pair of current electrodes and the separation between the center of each potential electrode set-up from the center of each pair of current electrodes is at least one or some greater multiple of the electrode spacing.

Selection of a given electrode spacing is determined by the objectives to be reached in a given survey. This spacing will range from very small (50 ft. or less) for very detailed surveys, up to 1,000 ft., or occasionally more, for broad recommaissance work. Other factors involved in the selection are concerned with the anticipated physical geometry of any possibly existing mineral occurrence which must include consideration of such factors as expected depth of burial to the top of the source, the dimensions of the source itself as well as of its electrical and other

physical properties. In general the greater the spacing the greater the maximum penetration and the less the lateral definition. With this dipole-dipole (Eltran) electrods configuration, the maximum possible effective penetration is from 1.0 times the electrode spacing in the first separation to 3.5 times the spacing on the 6th separation. In other words, with theoretically IDEAL conditions of completely isotropic-homogeneous resistivity in every direction both lateral and vertical, (a situation we never have), using 1,000 ft. dipoles, the Information obtained in the first dipole separation represents the average electrical composition of the materials from 0 to 1,000 ft; in the third separation from 0 to 2,000 ft; in the 6th separation from 0 to 3,500 ft. Actually, penetration is a function of the absolute resistivity distribution and magnitude which are most often rather complex. In practice, empirical results have shown that under average conditions the depth of penetration may vary from 0.2 to 2.0 times the electrode spacing from first to sixth dipole separation. The I. P. data obtained is plotted at a point that represents the geometric "bottom" of a hemisphere which has a radius equal to 1/2 the dipole separation, however, it must be emphasized that this value does not necessarily represent the electrical properties at that point, but actually the average of the properties of all the materials within the hemisphere. Furthermore, in the vicinity of sharply contrasting resistivity contacts the hamisphere

will be greatly distorted often providing for lateral translation of maximums and minimums. Therefore, it is unrealistic to attempt interpretation to a degree of accuracy greater than a minimum of about half the distance between any two adjacent depth points.

Fortunately geological (and therefore physical property) contacts are often sharp enough to create a pattern within the data that lends itself to more or less define analysis within the limitations above described.

Since we usually only effectively collect data from the surface with essentially two dimensional coverage, the exact vertical aspects are often the most difficult to analyze. For example, it is very hard to detect the presence of a relatively poor conductor, or non-polarizing horizon, lying below a good conductor, or polarizing layer, and if the upper horizon were on especially good conductor there would be no indication whatsoever of the lower zone.

In the case of an alternating series of conducting and insulating horizons the affect is to sverage the electrical properties of the entire section with a somewhat more attenuated result than if the whole section were a uniform equivalent of the same averaged conditions from surface to the point of maximum penetration. In the more usual case of non-sulfides, less conducting material, overlying a conducting (sulfides) zone that extends beyond the depth of maximum penetration, the data will

show no more than background polarization of its in separations that are smaller than the thickness of the overburden, with polarization uniformly increasing with depth until certain lateral and vertical limits related to the size, shape and position of the conducting horizon are exceeded. Normally PFE's of 0 +/- 5% are considered to be background, 5% to 10% plus as marginal, and 10% plus as definitely anomalous. However, this scaling of values will vary to some degree conditional upon areas and regions and variable geological (earth electrical) conditions. Occasionally negative PFE's are encountered and these may be explained by various rather technical situations, but generally they are not of serious consequence.

PRESENTATION OF DATA

Four separate quantities are measured or computed from the data acquired in the field. The first is the D. C. resistivity. The second is the percent frequency effect.

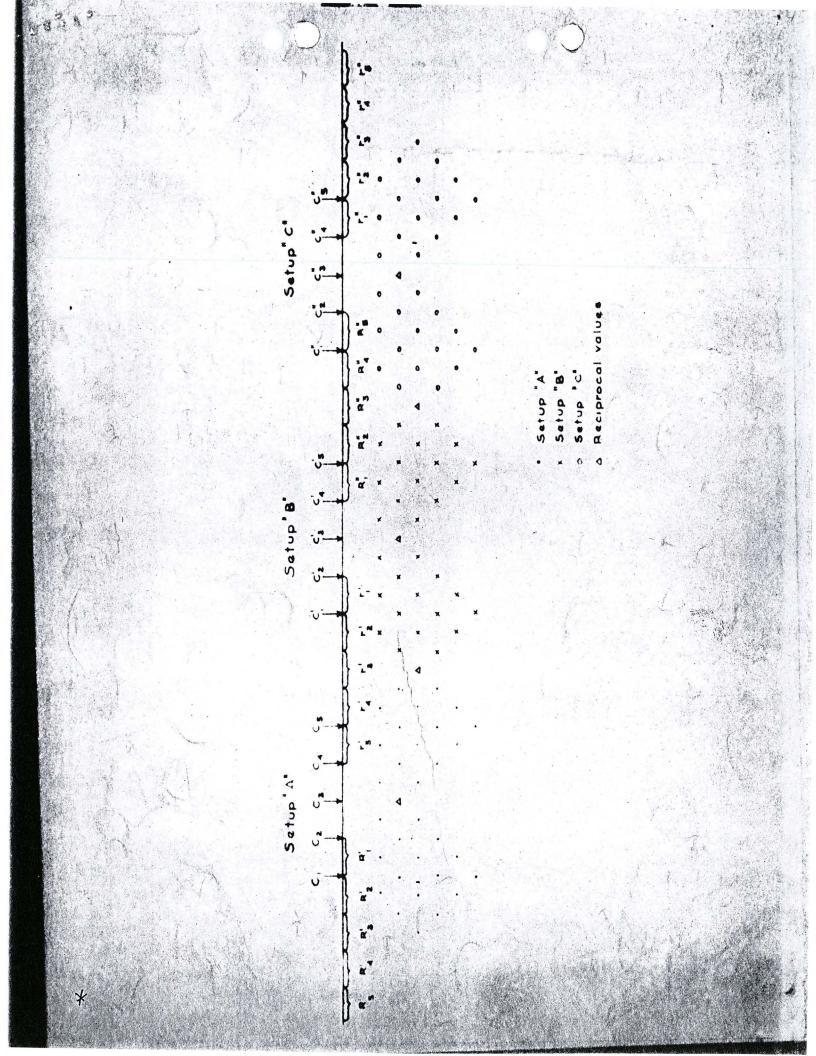
The third quantity is the so called "metallic conduction factor" which is simply the frequency effect divided by the D. C. registivity times 1,000, and the fourth is self potential.

method for plotting, presenting and interpreting results.

The D. C. resistivity is plotted uppermost on the sheet, the percent frequency effect (PFE) is plotted directly below the resistivities and the metallic conduction factor (MCF) is plotted mext below, leaving a space on the bottom of the sheet for self potential, topography and geology profiles.

The sectional contouring is arbitrary and is either done somewhat schematically or on a semi-logarithmic basis. The above three I. P. parameters may also be presented in contour plan, profile form, or both for each "n" or separation level along with the S. P. data if the results and the situation encountered warrants.

Schematic diagram illustrating the method of obtaining and plotting Eltran resistivity data. Diagram shows three separate current electrode spreads along a traverse line. In normal procedure, there are three dipole separations between current electrode spreads. The receiver setups are moved outwards from the ends of each current electrode spread usually until three dipole spacings separate the potential electrode setup from the near end of the spread. Current is "sent" to each possible pair of electrodes for each receiver setup. For instance, in Sender setup "B" when the receiver is receiving at R₁ only C₃ -C₂ and C₂-C₁ can be "sent" so that data at 1 and 2 dipole separations is obtained respectively. When the receiver is at R₅; C₅-C₄, C₄-C₃, C₃-C₂, and C₁-C₂ are sent and data is obtained for 3, 4, 5 and 6 dipole separations respectively. Each sender setup provides 33 data points.



MEMORANDUM

TO J. D. Mason

DATE September 3, 1961

FROM G. A. Freeman

BUBJECT: STANDARD KINE LEACHING

Attached is a diagramatic and written proposed flowsheet for a 100 ton/day Beap Leach operation at the Standard Fine.

The estimated costs and profit with a 1.9% Cu Head with 84% Cu recovery would be as follows:

Li	*	9		和概	
100	2	4	4	 SEE	

	Serap Iron (4800#/day) \$ 50.00	\$120.00
	Actd (10500//day) 4 20.00	109.00
	Milling and Crushing Labort	1000
	1 - Supt. \$25.0	。
	1 - Assayer 20.0	Control of the Contro
	1 - Cruster Fan & Maint. 18.0	一、一、一、一、一、一、一、一、一、一、一、一、一、一、一、一、一、一、一、
137	3 - Helpers 36.0	
	\$99.0	0 99.00
	*ining & Bauling - 2 men	
	(Crushing Labor in above)	110.00

Figure & Bangling	- Z sign
gatdeurs)	Labor in above) 110.00
Loader - \$20.00/	는 사람들이 되었다. 그는 항상 전략하게 되는 사람들이 되어 가득하다. 이번 사람들이 보고 있는 사람들이 되었다. 그런 사람들이 가득하는 것이다. 그렇게 다른 사람들이 다른 사람들이 다른 사람들이 다른 사람들이 되었다.
	lant - \$25.00/day 25.00
	31.78.00

TOTAL OPERATING COSTS - 54.68 PER TON

Reverse !

*

3200f of Copper into 80% Conc. or 2 Tons Conc. per day.

	*	310	1	CM	the	pot	would	be:
--	---	-----	---	----	-----	-----	-------	-----

	(1600	1 - 20)	1580 x	131	- 3.50			174-50
	T	reateen	t -			\$14.00	•	
	R	. R. Fe	1			4.8)	
	P	enalty.	(Grade) -		1.50		
	1	rucking	•			1.59	2	1000
457						520.8		20.80
Line.								+13.70
		Logo	3% He	yalty				20.70
			will be the				.	393,00

Not at mine would be:

2 Tons Come. s 5397.00 - 5666.00 er 56.86/Ton Ore Est PROVIY per TOL ORE (6.86 - 4.78) 2.08

MOTE: We would not have any mining costs on the 3000 - book tank of Dump Ore.

STANDARD MINE-HEAP LEACHING

PRELIMINARY TESTS INDICATE 1" ORE CONTAINING 1.9% CU WILL LEACH IN 24 HOURS WITH

36 MgSOh Solution and a recovery of 84.2%. Acid consumption is 3.24#/# of copper recovered and de-timed, shredged 1800 is replaced at the rate of 1.5#/# of recovered

Cu. Bulk density of the inon is 23#/Cu. Ft. and exposure is 125% of consumption.

Bulk density of precipitation vat residue is 115#/Cu. Ft. and bulk density of the screened

and washed cenent Cu is 120#/Cu. Ft. and contains 80% Cu. The following figures are

for a 100 ton/day leaching plants

100 F of the contains 3,800% of Cu, 3,200% of 84.2% of which can be recovered by Leaching with 10,400% of H250% in a solution averaging 3%. The acto strength will biminish as the one leaches - 6,000% of then must be exposed to the premiate solutions, 4,800% of which will be consumed.

THE PRESENT PLATFORM WILL HOLD 2-100 T PILES OF GRE. BY CHANGING ONE PILE EACH DAY, A LEACH-WARM-DRAIN AND CHANGE CYCLE OF 48 HR. CAN BE USED AS FOLLOWS:

LOAD PILE 5' DEEP, 28' ACROSS AT BASE AND 18' IN DIAMETER AT CREST (100 T

LEAGN WEEN \$1,000 GAL. OF M250h SOLUTION AVERAGING 3% AT 20.5 GAL./MIN. - 24

WASH WITH 2,400 GAL. OF STRIPPED SOLUTION AT 40 GAL./MIN. - 1

DRAIN - ABOVE SOLUTIONS GO TO PRECIPITATING VATS - 1

WASH WITH 2,400 GAL. OF STRIPPED SOLUTION AT 40 GAL./MIN. - 1

DRAIN TO PRECIPITATING VAT IF CU VALUES SUFFICIENT - 1

WASH WITH 2,400 GAL. OF FRESH WATER - 1

DRAIN - TO STRIPPED SOLUTION TANK FOR MAKE UP - 12

UNLOAD AND CLEAN PLATFORM - 48 HRS.

TWO PRECIPITATING VATS 5' x 25' x 30" - 42" WILL GIVE AMPLE CAPACITY FOR 3 DAYS

OPERATION EACH AND TIME FOR CLEANING AND RELOADING. THE CEMENT CU WILL BE WASHED THROUGH

A 10 MESH TROUBLE TO REMOVE COARSE IRON, ONTO A DRYING FLOOR WITH LOW WALLS AND SLOPING

SOFTOM TO BRAIN AND DRY FOR SHIPHENT.

THE SECOND AND THE WASH SOLUTIONS, THE STRIPPED SOLUTION FROM THE PRECIPITATING VATS, AND THE WATER BRAINED FROM THE CONCENTRATE WILL FLOW BY GRAVITY TO A 2,500
GAL. ACID PROOF SUMP, IN WHICH IS LOCATED AN ACID PROOF 1-1/2" PUMP WHICH WILL LIFT
IT TO A SIMILAR TANK AT HIGHER ELEVATION OR PUMP THE FIRST AND SECOND WASH SOLUTION TO
THE LEACHING NEAPS. FROM THE UPPER TANK THE STRIPPED SOLUTION AND CONCENTRATED ACID
WILL FLOW BY GRAVITY TO A MIXING TORK AND THEN BY AN IDENTICAL PUMP TO THE LEACH HEAPS.

THE SOLUTION LOBSES WILL BE BY EVAPORATION AND THE MOISTURE CONTENT OF THE LEACHED RESIDUE AND AND WILL BE COMPENSATED FOR BY THE 2,900 GAL./BAY OF FRESH WASH WATER USED ON THE THIRD WASH. THIS CAN BE VARIED WITHIN REASON TO SUIT THE CIRCUMSTANCES. THE CRUSHER WILL RUN 2 MOURS OR LESS PER DAY AND SHOULD BE POWERED BY AN INTERNAL COMBUSTION ENGINE. THE POWER FOR THE DEEP WELL PUMP WILL BE DETERMINED BY ITS LOCATION.

3,000 GAL./BAY OF FRESH WATER WOULD BE ABOUT THE MINIMUM. A 10 KW POWER UNIT WILL BE ADEQUATE FOR THE PUMPS, MIXER, TROMMEL AND LIGHTS.

A RUBBER-TIRED LOADER WILL BE NEEDED AND WILL OPERATE TWO SHIFTS A DAY, TE.,

IRON MAY BE STORED IN THE OPEN AND ADEQUATE SPACE IS AVAILABLE. ACID STORAGE CAPACITY WILL BEPEND ON THE MANNER IN WHICH IT IS SHIPPED. NARROW DRAINS IN THE CONCRETE, THAT THE LOADER CAN CROSS, AND PLASTIC PIPE WILL BE USED FOR ALL EXCEPT FRESH WATER. WALVES WILL BE HELD TO AN ABSOLUTE MINIMUM BY USING PLASTIC PLUGS AND PLASTIC PIPE THAT CAN BE MOVED FROM PLACE TO PLACE. SOLUTION ASSAYS FOR FE AND CUMPLE BE BY TITRATION UNTIL ADEQUATE COLORIMETRIC STANDARDS CAN BE MADE. FREE ACID CAN BE ASSAYS BY BILUTING TO A KNOWN AMOUNT AND READING WITH A PH METER. ORE

THE SHLY TIME TWO OPERATORS ARE NEEDED IS ON THE SWING SHIFT. THE SECOND OPERATOR ON THE MIS. SHIFT COULD OPERATE THE CRUSHER AND SERVICE THE EQUIPMENT. THE SECOND OPERATOR ON THE BAY SHIFT COULD BE THE ASSAYER. SIX MEN/24 MRS. COULD PERFORM ALL THE HILLING OPERATION AND PRODUCE 3,2005 CU/DAY. THE DIRECT EXPENSES WOULD INCLUDE 4,800% 1800/8AT, 10,4005 ACID/DAY, FUEL AND SERVICE FOR A LOADER 16 MRS./DAY, SAME FOR CRUSHER SAIVE & MRS./DAY, FUEL AND SERVICE FOR A LOADER 16 MRS./DAY AND DEEP WELL

REFERENCE 1 F1 <	* GENERAL REFER ABGMT CLIPPING_ LES	ENCES
REFERENCE 2 F2 <	ABGMT - USBM FILE DATA	
REFERENCE 3 F3 <	ADMR FILE DATA	
REFERENCE 4 F4 <	BLM DISTRICT SHEET 561	
MARO CONT	THERE ARE TWO OPENINGS:	SHORT TUNNEL
•	LEADING TO A SHALLOW SHAFT. >	
	(134 USGS MAP MF -934, 1978)	
N.S	SC NW-SE NORMAL FAULTS IN 2 MILE RADIU	S BOTH NORTH AND WEST OF MINES
		6
		•
,		
1		

LCOND HOMBEN	U.S. CRIB—SITE RECORD IDENTIFI RECORD TYPE 820 (12.1.1.1.1.1.1.1.1.1.1.1.1.1.1.1.1.1.1.	CATION DEPOSIT NUMBER 840 <
	YR. MO. G2 < ROTH, FRANCES A.	GEST. DON
	(last, first, middle initial)	(kast, first, middle initial) NAMEA10 COPPER STANDARD MINE
REPORTER AFFILIATION	GS (ABGM) STANDARD COPPER, STANDARD GROUN	
Maria Santa	LOCATION	1
MINING DISTRICT/AREA	ASO SILVER REEF DISTRICT	
COUNTY PHYSIOGRAPHIC PROV	A60 PINAL	STATE A50 (A.Z.) COUNTRY A40 (U.S.
DRAINAGE AREA	A62 (1,5,0,5,0,3,0,3,1/)) TAND STATUS A64 (0.11/1.11/1.11/1.11/1.11/1.11/1.11/1.11
QUADRANGLE NAME SECOND QUAD NAME	A92 (SECOND QUAD SCALE A91
ELEVATION	A107 (1.7,0,0,8 F.T)	
UTM	*ACCURACY	GEODETIC *LATITUDE A70 <n< td=""></n<>
	3.4.1.9.0.0.0.) 4.2.5.5.0> ESTIMATED EST <	*LONGITUDE A80 <
CADASTRAL		
TOWNSHIP(S)	۸۲۲< <u>٥,٥,۶,১,۰,۴, , , , , , , , , , , , , , , , , , </u>	*RANGE(S) A78<(0,0,5,5,:,\begin{array}{cccccccccccccccccccccccccccccccccccc
SECTION FRACTION(S)	A76 W 2	
MERIDIAN(S)	ABI GILA AND SALT RIVER	
POSITION FROM NEARE	EST PROMINENT LOCALITY A82 ABOUT 1.5 MILES SOUTH	SOUTHWEST OF WHITE HORSE PASS
	A83 CLAIMS LOCATED ALONG SOUTH EAST SO THIRDS OF SECTION 25 AND EXTEND SLIGH	SLOPE OF SILVER REEF MOUNTAINS
WELLER INO	THIND OF SECTION DO THE EXTENS ONG!	

^{*} ESSENTIAL INFORMATION + ESSENTIAL SOMETIMES OR HIGHLY RECOMMENDED

+	CON COPPER SILICATES CHRYSOCOLL	
GEN. ANALYTICAL DATA	C43 <	
COM. INFO. COMMENTS	C50 \	
* SIGNIFICANCE	PRODUCER	
MAJOR PRODUCTS	MAJOR (C.4, b) b	NON -PRODUCER
MINOR PRODUCTS	MINOR A.G.	MAIN COMMODITIES PRESENT C11 (
	POTEN (A, U, b)	MINOR COMMODITIES PRESENT C12 (, , , b' , , b' , , b' , , b' , , b' , , b' , , b' , , b' , , b' , , b' , , b' , , b' , , b' , , b' , , , , , , , , , , , , , , , , , , , , , , , , , , , , , , , , , , , , , , , , , , , , , , , , , , , , , , , , , , , , , , , , , , , , , , , , , , , , , , , , , , , , , , , , , , , , , , , , , , , , , , , , , , , , , , , , , , , , , , , , , , , , , , , , , , , , , , , , , , , , , , , , , , , , , , , , , , , , , , , , , , , , , , , , , , , , , , , , , , , , , , , , , , , , , , , , , , , , , , , , , , , , , , , , , , , , , , , , , , , , , , , , , , , , , , , , , , , , , , , , , , , , , , , , , , , , , , , , , , , , , , , , , , , , , , , , , , , , , , , , , , , , , , , , , , , , , , , , , , ,
OCCURRENCES	OCCUR	OCCURRENCES OCCUR
	D	
	PRODUCER *PI	RODUCTION
PRODUCTION (cir	cle) PRODUCTION SIZE MED LGE (circle one)	NON-PRODUCER
_	(circle one)	PRODUCTION UND NO (circle one)
CTATUC	EXPLODATION OF THE PROPERTY OF	ON OR DEVELOPMENT
STATUS	PRODUCER	The state state of the state of
		NON -PRODUCER
	STATUS AND ACTIVITY 420	STATUS AND ACTIVITY A20 ()
DISCOVERER	120 LOSS BROTHERS (?)	
EAR OF DISCOVERY	LIO (1890'S) TNATI DE DE DISCOVERY LEO	YEAR OF FIRST PRODUCTION 148 () YEAR OF LAST PRODUCTION 145 (1965
RESENT/LAST OWNER	A12 J. A. BARNHARD (1960)	YEAR OF LAST PRODUCTION L45 < 1965
KESENT/LAST OPERATOR	AIS POWDERED METALS CORP. (1968)	
ALL PATEN	ED CLAIMS (1698)	UIS, SUMMIT, COWBOY, CROWN, ESPERANZA AND MILL
	110/0/	
	m/	TION OF PERSON
EDOCIT TYPE:		TION OF DEPOSIT
EPOSIT TYPE(S) EPOSIT FORM/SHAPE	CAO VEIN / SHEAR ZONE	
EPTH TO TOP	M20<	
EPTH TO BOTTOM	M30 UNITS M31	MAXIMUM LENGTH MAO 4000) UNITS MAI FT
EPOSIT SIZE	M15 SMALD M15 MEDIUM M15 LARGE (circle one)	MAXIMUM WIDTH M50 \ VINITS M51 \
TRIKE	M70 (NE	MAXIMUM THICKNESS M60 (30) *UNITS M61 < FT
IDECTION FOR SHIP IOS		DIP MARO (
	M100 <	> **DIP **M80 < > **PLUNGE M90 <
	M110 <	DIP MASO <
Workings are: SURFACE	M110 <	
EP.DESC. COMMENTS Workings are: SURFACI DEPTH BELOW SURFACE ENGTH OF WORKINGS	M100 DESCRIPTI M120 UNDERGROUND M130 BOTH M140 (circle one) M160 250	DIP
Workings are: SURFACE ENGTH OF WORKINGS ESC. OF WORK, COM. A PERPEN	M100 DESCRIPTI M120 UNDERGROUND M130 BOTH M140 (circle one) M160 250 UNITS M161 FT M170 370 1000 UNITS M171 FT M220 WORKING LIMITED TO ESPERANZI DICHLAR SHAFT OF 165FT AND A 250	DON OF WORKINGS OVERALL LENGTH M190 \ OVERALL AREA M210 \ OVERALL
Workings are: SURFACE ENGTH OF WORKINGS ESC. OF WORK, COM. A PERPEN	M100 DESCRIPTI M120 UNDERGROUND M130 BOTH M140 (circle one) M160 250 UNITS M161 FT M170 370 1000 UNITS M171 FT M220 WORKING LIMITED TO ESPERANZI DICHLAR SHAFT OF 165FT AND A 250	DON OF WORKINGS OVERALL LENGTH M190 \ OVERALL AREA M210 \ OVERALL
Workings are: SURFACE ENGTH OF WORKINGS ESC. OF WORK, COM. A PERPEN	M100 M110 DESCRIPTI M120 UNDERGROUND (M130) BOTH M140 (circle one) M160 (250) 'UNITS M161 (FT M170 (370 1000) 'UNITS M171 (FT M220 (WORKING LIMITED TO ESPERANZI DICHLAR SHAFT OF 165FT AND A 250 SHAFT HAS DRIFTS AT 100FT LEVEL;	DON OF WORKINGS OVERALL LENGTH M190 \ OVERALL AREA M210 \ OVERALL
Workings are: SURFACE ENGTH OF WORKINGS ESC. OF WORK, COM. A PERPEN	M100 M110 DESCRIPTI M120 UNDERGROUND (M130) BOTH M140 (circle one) M160 (250) UNITS M161 FT M170 (370 1000) UNITS M171 FT M220 WORKING LIMITED TO ESPERANZ DICULAR SHAFT OF 165FT AND A 250 SHAFT HAS DRIFTS AT 100FT LEVEL;	DON OF WORKINGS OVERALL LENGTH M190 \ OVERALL AREA M210 \ OVERALL
Workings are: SURFACE DEPTH BELOW SURFACE ENGTH OF WORKINGS DESC. OF WORK. COM. J.S. A PERPEN THE LONGER AGE OF HOST ROCK(S)	M120 UNDERGROUND (M130) BOTH M140 (circle one) M160 250 VUNITS M161 FT M170 370 1000 VUNITS M171 FT M220 WORKING LIMITED TO ESPERANZE DICHLAR SHAFT OF 165FT AND A 250 SHAFT HAS DRIFTS AT 100FT LEVEL;	DON OF WORKINGS OVERALL LENGTH M190 \ OVERALL AREA M210 \ OVERALL
Workings are: SURFACE ENGTH OF WORKINGS ESC. OF WORK. COM. IS A PERPEN THE LONGER AGE OF HOST ROCK(S) HOST ROCK TYPE(S)	M100 M110 DESCRIPTI M120 UNDERGROUND (M130) BOTH M140 (circle one) M160 (250) 'UNITS M161 (FT) M170 (370 1000) 'UNITS M171 (FT) M220 WORKING LIMITED TO ESPERANZI DICHLAR SHAFT OF 165FT AND A 250 SHAFT HAS DRIFTS AT 100FT LEVEL; KI (T.E.R.T., B., B., C., C., C., C., C., C., C., C., C., C	DIP M80 (PILINGE M90 (ON OF WORKINGS OVERALL LENGTH M190 (OVERALL WIDTH M200 (OVERALL AREA M210 (OVERALL AREA M210 (OVERALL AREA M210 (OVERALL AREA M210 (OVERALL AREA M210 (OVERALL AREA M210 (OVERALL AREA M210 (OVERALL AREA M210 (OVERALL AREA M210 (OVERALL AREA M210 (OVERALL AREA M210 (OVERALL AREA M210 (OVERALL AREA M210 (OVERALL AREA M210 (OVERALL AREA M210 (OVERALL AREA M210 (OVERALL AREA M210 (OVERALL AREA M210 (OVERALL AREA M210 (OVERALL AREA M210 (OVERALL AREA M210 (OVERALL A
Workings are: SURFACE ENGTH OF WORKINGS ESC. OF WORK. COM. J.S. A PERPEN THE LONGER AGE OF HOST ROCK(S) AGE OF IGNEOUS ROCK	MATOO MATOO MATOO MATOO MATOO DESCRIPTI MATOO MATOO	DIP M80 (PILINGE M90 (ON OF WORKINGS OVERALL LENGTH M190 (OVERALL WIDTH M200 (OVERALL AREA M210 (OVERALL AREA M210 (OVERALL AREA M210 (OVERALL AREA M210 (OVERALL AREA M210 (OVERALL AREA M210 (OVERALL AREA M210 (OVERALL AREA M210 (OVERALL AREA M210 (OVERALL AREA M210 (OVERALL AREA M210 (OVERALL AREA M210 (OVERALL AREA M210 (OVERALL AREA M210 (OVERALL AREA M210 (OVERALL AREA M210 (OVERALL AREA M210 (OVERALL AREA M210 (OVERALL AREA M210 (OVERALL AREA M210 (OVERALL AREA M210 (OVERALL A
Workings are: SURFACE DEPTH BELOW SURFACE ENGTH OF WORKINGS DESC. OF WORK. COM. IS A PERPEN THE LONGER AGE OF HOST ROCK(S) AGE OF IGNEOUS ROCK GNEOUS ROCK TYPE(S)	M100 M110 DESCRIPTI M120 UNDERGROUND (M130) BOTH M140 (circle one) M160 (250) 'UNITS M161 (FT) M170 (370 1000) 'UNITS M171 (FT) M220 WORKING LIMITED TO ESPERANZI DICHLAR SHAFT OF 165FT AND A 250 SHAFT HAS DRIFTS AT 100FT LEVEL; KI (T.E.R.T., B., B., C., C., C., C., C., C., C., C., C., C	DIP M80 (PILINGE M90 (ON OF WORKINGS OVERALL LENGTH M190 (OVERALL WIDTH M200 (OVERALL AREA M210 (OVERALL AREA M210 (OVERALL AREA M210 (OVERALL AREA M210 (OVERALL AREA M210 (OVERALL AREA M210 (OVERALL AREA M210 (OVERALL AREA M210 (OVERALL AREA M210 (OVERALL AREA M210 (OVERALL AREA M210 (OVERALL AREA M210 (OVERALL AREA M210 (OVERALL AREA M210 (OVERALL AREA M210 (OVERALL AREA M210 (OVERALL AREA M210 (OVERALL AREA M210 (OVERALL AREA M210 (OVERALL AREA M210 (OVERALL AREA M210 (OVERALL A
Workings are: SURFACE DEPTH BELOW SURFACE ENGTH OF WORKINGS DESC. OF WORK. COM. J.S. A PERPEN THE LONGER AGE OF HOST ROCK(S) AGE OF IGNEOUS ROCK. GNEOUS ROCK TYPE(S) AGE OF MINERALIZATIO	DESCRIPTI M120 UNDERGROUND M130 BOTH M140 (circle one) M160 250 UNITS M161 FT M170 370 1000 UNITS M171 FT M170 WORKING LIMITED TO ESPERANZ. DICHLAR SHAFT OF 165FT AND A 250 SHAFT HAS DRIFTS AT 100FT LEVEL. K1 (T.E.R.T	DON OF WORKINGS OVERALL LENGTH M190 \ OVERALL AREA M210 \ OVERALL
Workings are: SURFACE DEPTH BELOW SURFACE ENGTH OF WORKINGS DESC. OF WORK. COM. I.S. A PERPEN THE LONGER AGE OF HOST ROCK(S) AGE OF IGNICOUS ROCK AGE OF MINERALS (NOT O DEEC CONTROL/LOCUS	DESCRIPTI M120 UNDERGROUND (M130) BOTH M140 (circle one) M160 250 UNITS M161 FT M170 370 1000 UNITS M171 FT M220 WORKING LIMITED TO ESPERANZI SHAFT HAS DRIFTS AT 100 FT LEVEL; KILLERT IN A 250 KILLERT IN IN INC. KILLERT IN INC. KILLERT IN IN IN INC. KILLERT IN IN IN INC. KILLERT IN	ON OF WORKINGS TOVERALL LENGTH M190 (
Workings are: SURFACE DEPTH BELOW SURFACE ENGTH OF WORKINGS DESC. OF WORK. COM. J.S. A PERPEN THE LONGER AGE OF HOST ROCK(S) AGE OF IGNEOUS ROCK AGE OF IGNEOUS ROCK AGE OF MINERALIZATIO DEFET. MINERALS (NOT O DEFET. MINERALS (NOT O DEFET. TRENDS/STRU WAJ. REG. TRENDS/STRU	DESCRIPTI M120 UNDERGROUND (M130) BOTH M140 (circle one) M160 250 UNITS M161 FT M170 370 1000 UNITS M171 FT M220 (NORKING LIMITED TO ESPERANZI BICHLAR SHAFT OF 165FT AND A 250 SHAFT HAS DRIFTS AT 100FT LEVEL, KIXTLE, R.T	ON OF WORKINGS TOVERALL LENGTH M190 (
Workings are: SURFACE ENGTH OF WORKINGS ESC. OF WORK. COM. IS A PERPEN THE LONGER AGE OF HOST ROCK(S) AGE OF IGNEOUS ROCK GNEOUS ROCK TYPE(S) AGE OF MINERALIZATIO FERT. MINERALIZATIO FERT. MINERALIZATIO ORE CONTROL/LOCUS MAJ. REG. TRENDS/STRU TECTONIC SETTING	MATON MA	DION OF WORKINGS OVERALL LENGTH M190 \ OVERALL LENGTH M190 \ OVERALL LENGTH M190 \ OVERALL AREA M210 \ A AND COWBOY CLAIMS; ON ESPERANZA CLAIM THIS OFT SHAFT WITH VERTICAL AND INCLINED SECTIONS 200 FT LEVEL AND 250 FT LEVEL; ON THE COWBOY CLAIM GEOLOGY H BLOCKS FAULTED AGAINST PREC ORACLE GRANITE EW AND
Workings are: SURFACE DEPTH BELOW SURFACE ENGTH OF WORKINGS DESC. OF WORK. COM. IS A PERPEN THE LONGER AGE OF HOST ROCK(S) AGE OF IGNEOUS ROCK. GNEOUS ROCK TYPE(S) AGE OF MINERALS (NOT O DEE CONTROL/LOCUS MAJ. REG. TRENDS/STRU TECTONIC SETTING SIGNIFICANT LOCAL STR	MATOO MA	ON OF WORKINGS TOVERALL LENGTH M190 (
Workings are: SURFACE DEPTH BELOW SURFACE ENGTH OF WORKINGS DESC. OF WORK. COM. J.S. A PERPEN THE LONGER AGE OF HOST ROCK(S) AGE OF IGNEOUS ROCK GNEOUS ROCK TYPE(S) AGE OF MINERALIZATIO DEPT. MINERALIZATIO DEPT. MINERALIZATIO SECONTROL/LOCUS WAJ. REG. TRENDS/STRU SECONIFICANT ALTERATIO	MATOO MA	DION OF WORKINGS OVERALL LENGTH M190 \ OVERALL LENGTH M190 \ OVERALL LENGTH M190 \ OVERALL AREA M210 \ A AND COWBOY CLAIMS; ON ESPERANZA CLAIM THIS OFT SHAFT WITH VERTICAL AND INCLINED SECTIONS 200 FT LEVEL AND 250 FT LEVEL; ON THE COWBOY CLAIM GEOLOGY H BLOCKS FAULTED AGAINST PREC ORACLE GRANITE EW AND
Workings are: SURFACE DEPTH BELOW SURFACE ENGTH OF WORKINGS DESC. OF WORK. COM. IS A PERPEN THE LONGER AGE OF HOST ROCK(S) HOST ROCK TYPE(S) AGE OF IGNEOUS ROCK GNIEOUS ROCK TYPE(S) AGE OF MINERALIZATIO DEPT. MINERALIZATIO DEPT. MINERALIZATIO SECTIONIC SETTING SIGNIFICANT ALTERATIO REOCESS OF CONC./ENR	MATON MA	DION OF WORKINGS OVERALL LENGTH M190 \ DINITS M191 \ DINITS M201 \ DINI
Workings are: SURFACE DEPTH BELOW SURFACE ENGTH OF WORKINGS DESC. OF WORK. COM. IS A PERPEN THE LONGER AGE OF HOST ROCK(S) AGE OF IGNEOUS ROCK GNEOUS ROCK TYPE(S) AGE OF MINERALIZATIO DEPET. MINERAL (NOT O DRE CONTROL/LOCUS WAJ. REG. TRENDS/STRU SIGNIFICANT LOCAL STR SIGNIFICANT ALTERATIO PROCESS OF CONC./ENR FORMATION AGE	DESCRIPTI M120 UNDERGROUND (M130) BOTH M140 (circle one) M160 (250) UNITS M161 (FT M170 (370 1000) UNITS M171 (FT M220 WORKING LIMITED TO ESPERANZ. SHAFT HAS DRIFTS AT 100FT LEVEL. KIXTERT.	DION OF WORKINGS OVERALL LENGTH M190 \ DINITS M191 \ DINITS M201 \ DINI
Workings are: SURFACE DEPTH BELOW SURFACE ENGTH OF WORKINGS DESC. OF WORK. COM. J.S. A PERPEN THE LONGER AGE OF HOST ROCK(S) AGE OF HOST ROCK GNEOUS ROCK TYPE(S) AGE OF MINERALIZATIO DEPTH MINERALS (NOT O D D D D D D D D D D D D D D D D D D D	DESCRIPTI M120 UNDERGROUND (M130) BOTH M140 (circle one) M160 250	DION OF WORKINGS OVERALL LENGTH M190 \ DINITS M191 \ DINITS M201 \ DINI
Workings are: SURFACE DEPTH BELOW SURFACE ENGTH OF WORKINGS DESC. OF WORK. COM. J.S. A PERPEN THE LONGER AGE OF HOST ROCK(S) AGE OF IGNEOUS ROCKI AGE OF IGNEOUS ROCKI GRIEDOUS ROCK TYPE(S) AGE OF IGNEOUS ROCKI GRIEDOUS ROCKI FECTONIC SETTING ENGLICANT LOCAL STR SIGNIFICANT LOCAL STR	DESCRIPTI M120 UNDERGROUND (A130) BOTH M140 (circle one) M160 250 UNITS M161 FT M170 370 1000 UNITS M171 FT M220 WORKING LIMITED TO ESPERANZI DICHLAR SHAFT OF 165FT AND A 250 SHAFT HAS DRIFTS AT 100FT LEVEL, KIXTLE, R.T	DION OF WORKINGS OVERALL LENGTH M190 \ DINITS M191 \ DINITS M201 \ DINI
Workings are: SURFACE DEPTH BELOW SURFACE ENGTH OF WORKINGS DESC. OF WORK. COM. IS A PERPEN THE LONGER AGE OF HOST ROCK(S) AGE OF IGNICOUS ROCK AGE OF IGNICOUS ROCK AGE OF MINERALIS (NOT O DRE CONTROL/LOCUS MAJ. REG. TRENDS/STRU TECTONIC SETTING SIGNIFICANT LOCAL STR SIGNIFICANT LOCA	MATOO MATIO MATIO MATIO MATOO MATIO MATOO MA	DION OF WORKINGS OVERALL LENGTH M190 \ DINITS M191 \ DINITS M201 \ DINI
Workings are: SURFACE DEPTH BELOW SURFACE LENGTH OF WORKINGS DESC. OF WORK. COM. J.S. A PERPEN THE LONGER AGE OF HOST ROCK(S) AGE OF IGNEOUS ROCK GNEOUS ROCK TYPE(S) AGE OF MINERALIZATIO DERT. MINERAL (NOT O DERT. MINERAL STRI SEGNIFICANT ALTERATION SIGNIFICANT ALTERATION	DESCRIPTI M120 UNDERGROUND (A130) BOTH M140 (circle one) M160 250 UNITS M161 FT M170 370 1000 UNITS M171 FT M220 WORKING LIMITED TO ESPERANZI DICHLAR SHAFT OF 165FT AND A 250 SHAFT HAS DRIFTS AT 100FT LEVEL, KIXTLE, R.T	DION OF WORKINGS OVERALL LENGTH M190 \ DINITS M191 \ DINITS M201 \ DINI
Workings are: SURFACE DEPTH BELOW SURFACE LENGTH OF WORKINGS DESC. OF WORK. COM. J.S. A PERPEN THE LONGER AGE OF HOST ROCK(S) HOST ROCK TYPE(S) AGE OF IGNEOUS ROCK GNEOUS ROCK TYPE(S) AGE OF MINERALS (NOT O DRE CONTROL/LOCUS MAJ. REG. TRENDS/STRU TECTONIC SETTING SIGNIFICANT LOCAL STR SIGNIFICANT ALTERATIO PROCESS OF CONC./ENR FORMATION NAME SECOND FM AGE SECOND FM AGE SECOND FM NAME GNEOUS UNIT AGE GNEOUS UNIT NAME	MATON MA	DION OF WORKINGS OVERALL LENGTH M190 \ DINITS M191 \ DINITS M201 \ DINI
Workings are: SURFACE DEPTH BELOW SURFACE ENGTH OF WORKINGS DESC. OF WORK. COM. LS. A PERPEN THE LONGER AGE OF HOST ROCK (S) HOST ROCK TYPE(S) AGE OF IGNEOUS ROCK GNEOUS ROCK TYPE(S) AGE OF MINERALISATIO DEPT. MINERALS (NOT O DEPT. MINERALS (NOT O DEPT. MINERALS (NOT O DEPT. MINERALS (SI DECTONIC SETTING SIGNIFICANT LOCAL STR DECTONIC SETTING SIGNIFICANT ALTERATION PROCESS OF CONC./ENR FORMATION NAME SECOND FM NAME GNEOUS UNIT AGE GNEOUS UNIT AGE GNEOUS UNIT NAME SECOND IG. UNIT AGE GNEOUS UNIT NAME SECOND IG. UNIT AGE	MATON MA	DION OF WORKINGS OVERALL LENGTH M190 \ OVERALL LENGTH M190 \ OVERALL LENGTH M190 \ OVERALL AREA M210 \ A AND COWBOY CLAIMS; ON ESPERANZA CLAIM THIS OFT SHAFT WITH VERTICAL AND INCLINED SECTIONS 200 FT LEVEL AND 250 FT LEVEL; ON THE COWBOY CLAIM GEOLOGY H BLOCKS FAULTED AGAINST PREC ORACLE GRANITE EW AND
Morkings are: SURFACE DEPTH BELOW SURFACE ENGTH OF WORKINGS DESC. OF WORK. COM. LS. A PERPEN THE LONGER AGE OF HOST ROCK(S) AGE OF HOST ROCK HOST ROCK TYPE(S) AGE OF IGNEOUS ROCK GRIEGOUS ROCK TYPE(S) AGE OF MINERALS (NOT O DEPT. MINERALS (NOT O DEPT. MINERALS ECTONIC SETTING EGONIFICANT LOCAL STR ECTONIC SETTING EGONIFICANT ALTERATION ROCESS OF CONC./ENR FORMATION NAME EGORMATION NAME EGECOND FM NAME EGECOND FM NAME EGECOND FM NAME EGECOND IG. UNIT AGE EGECOND IG. UNIT NAME	DESCRIPTI M120 UNDERGROUND M130 BOTH M140 (circle one) M160 250 'UNITS M161 FT M170 250 UNITS M161 FT M170 25 LOO 'UNITS M171 FT M120 WORKING LIMITED TO ESPERANZ. DICHLAR SHAFT OF 165FT AND A 250 SHAFT HAS DRIFTS AT 100FT LEVEL. KI (T.E.R.T	DION OF WORKINGS OVERALL LENGTH M190 \ OVERALL LENGTH M190 \ OVERALL LENGTH M190 \ OVERALL AREA M210 \ A AND COWBOY CLAIMS; ON ESPERANZA CLAIM THIS OFT SHAFT WITH VERTICAL AND INCLINED SECTIONS 200 FT LEVEL AND 250 FT LEVEL; ON THE COWBOY CLAIM GEOLOGY H BLOCKS FAULTED AGAINST PREC ORACLE GRANITE EW AND
P.DESC. COMMENTS Workings are: SURFACE EPTH BELOW SURFACE ENGTH OF WORKINGS ESC. OF WORK. COM. J.S. A PERPEN THE LONGER AGE OF HOST ROCK(S) AGE OF HOST ROCK TYPE(S) AGE OF IGNEOUS ROCK GONEOUS ROCK TYPE(S) AGE OF MINERALS (NOT O DET. MI	DESCRIPTI M120 UNDERGROUND M13D BOTH M140 (circle one) M160 250	DION OF WORKINGS OVERALL LENGTH M190 \ OVERALL LENGTH M190 \ OVERALL LENGTH M190 \ OVERALL AREA M210 \ A AND COWBOY CLAIMS; ON ESPERANZA CLAIM THIS OFT SHAFT WITH VERTICAL AND INCLINED SECTIONS 200 FT LEVEL AND 250 FT LEVEL; ON THE COWBOY CLAIM GEOLOGY H BLOCKS FAULTED AGAINST PREC ORACLE GRANITE EW AND

Interview with G. H. Perevill, Benson, April 6, 1965.

According to Perevill, R. L. Whitelock, et al, of Payson, Utah have taken a option on the Standard Claims as of April 1, 1965. Whitelock is sending a geologist in to map the mine area as of the 10th or 11th. Whitelock wants to leach the ore. The shipment, previously made by CHarles Holder, ran 14.8 percent alumina and 57.2 percent SiO2. According to Perevill, Walt Heinrich, of Tucson, ran geophysical tests on the mine area and reported no sulphide indications down to 600 feet. Since the mine and other mineralized spots are in andesitic flows the ore potential could easily be confined to these andesitic flows. To the north, next to the Silver Reef mine, granite underlies the flows, so that detailed data on the pitch of this contact could be used to determine the possible depth of the andesite flows to the SE and thus broadly project the possible andesite depth at the Standard Group. However, a well placed hole on the Standard Group SW of the main shaft might better accomplish this, in addition to obtaining the grade of the mineralized material. A new well was recently sunk at the Indian Village a mile east of the property and this reportedly struck a good flow of water. Since the 75-foot level of the mine is open a drill site in this drift near its SE end could be such a site to serve several holes in different directions, both horizontally or vertically. A fault crosses the saddle to the north and forms the Silver Reef vein which is offset at two places by transverse faults.

LAS MEMO 4/6/65

7/15/65 - Mr. C. L. Whitelock (note correct initials) 494 S. Main, Payson, Utah, says he has optioned this property, also the Saddle Mountain Mine and the Adjust Group all in Pinal County. Mr. Whitelock visited the office to check files on Says he will send his engineer and geologist in to look at these properties. them also. ms.

Mr. Steve E. Tima, 2409 W. Orangewood, Apt. E, Phoenix, Arizona - visited office 8/10/66 and said that Powdered Metals Corporation has leased this property. (See Powdered Metals file)

8/10/66 ms

9-20-67 Location: 102 miles S of Casa Grande on road to Quijotoa and Sells, thence 3 miles southeast to property.

punion of a dealing

Admission to the property was barred by a padlocked gate about 1/4 mile from the mine buildings. From that gate no evidence of activity at the time was visible. A drill rig is mounted on the side of the hill, but it was not running and no men were around it.

Memo - RFP

A Z A DEPARTMENT OF MINE. L GOURCES Mineral Building, Fairgrounds Phoenix, Arizona

١

1.	Information from: G. W. Irvin, Field Engineer
	Address: (Standard Group)
2.	Mine: Powdered Metals Corp. 3. No. of Claims - Patented
	Unpatented
4.	Location:
5.	Sec Tp Range 6. Mining District
7.	Owner:
8.	Address:
9.	Operating Co.:
10.	Address:
11.	President:12. Gen. Mgr.:
13.	Principal Metals:14. No. Employed:
15.	Mill, Type & Capacity:
16.	Present Operations: (a) Down (b) Assessment work (c) Exploration (d) Production (e) Ratetpd.
17.	New Work Planned:
18.	Miscl. Notes: Visited property - Gate locked. On Jan. 29, 1968 they are going to have a program at the Desert Sun Motel at which
	Norman Hatcher will describe the process and have a guided tour through the plant.
Date	9: 1/17/68 Jul.
Date	(Signature) (Field Engineer)

DEPARTMENT OF MINERAL RESOURCES

STATE OF ARIZONA FIELD ENGINEERS REPORT

Mine

STANDARD MINE

Date

1/20/65

District

SILVER REEF MOUNTAINS, PINAL COUNTY

Engineer

Lewis A. Smith

Subject:

MINE VISIT and CONFERENCE with Joe Barnhart and George Freeman, in Casa Grande 1/20/65

Note: No one was at the mine at the time of visit.

PROPERTY: 7

7 Claims.

OWNER:

J. A. (Joe) Barnhard, 1912 W. Holly Street, Phoenix (253-3683)

LESSEE:

Charles Neil Holder, 5901 W. Flower, Phoenix (278-7987)

WORK: Esparanca Shaft 100' deep (all oxide ore) with drifts, in two directions. On the Cowboy claim 1000 or so, feet NW of the shaft, a cut shows considerable oxidized copper staining along a narrow fracture. This mine was tested by Al. Stovall (who found that reserves were small and alumina high) so did not go ahead with it).

Note: Mr. Barnhard stated that he had reports on the property that we could see, but that Holder had them. A later telephone conference with Holder was held and he said that he will bring the reports in and discuss leaching with us.


*

COMPOSITE GROUP OF ASSAYS

	Ag. Oz.	Au. Oz.	Cu	9	Cowboy Claim
1.	2.03	0.02	9.24	Below Cliff on Cowboy Claim	**
2.	0.80	0.01	6.75		**
3. (1)	, ac - ac - ac	-	7.10		**
4. (2)			2.35		tt
5. (1)			3.00	•	. 11
6. (2)			5.96		**
7. (3)			2.02	-	11
8. (41404)		(#7	3.05		11
9. (6)			5.50		11
10 (7)			13.30		tion "
11 (2)			4.25		f1
12 (3)			3.84	-	*1
12 (0)			• • • •	olo plio	
				Es	peranza Claims
13. (1)			1.15		"
14. (2)				45 Ft Between shaft & Y	*1
15. (3)			1.45		**
16. (4)			3.25	-	11
17. (5)			0.50		11
18. (44333)			1.25	9	**
19. (2)			4.30		
~ (- /				(see No. 2 above	
20. (3)			0.35		**
21. (4)			12.15	11 0	**
22. (371 Flagg)			2.70		**
23. (372 Flagg)			2.25	11 11 11	**
24. (373 Flagg)			5.35	Face SW drift on 100 level	**
25. (274 Flagg)		5	5.25		**
26. (375 Flagg)			2.20		**
27. (44335)			4.55		**
28.			9.12	•	r "
29. (1)			3.32		- !!
30. (4)			2.02		**
31. (5)			3.31	Back 20' of crosscut W of Y	**
32. (6)			3.57		"
33. (7)			1.35		
34. (8)			2.42		***
35. (1)			1.94		**
36. (2)			4.18	" "	
37. (91772)			6.75	No designation	
38. (41404)			1.50		
39. (6)			2.40	- I	nza Shaft.
40. (A)			1.95		
41. (B)			7.70	• •	
42. (1) Large (F	rank Free		6.53		
42. (2) Small (" "		2.10		
43.	11 11		3.00		

Oz. Ag. Au. Oz. Cu 44. (2) (Frank Free) 45. (3) 46. (1) 47. (2) 48. (Frank Free) 49. (Frank Free) Au. Oz. Cu 5.96 "High grade" Esperanza 2.02 Low grade 1.94 Sample (Sydney B. Moeur) 1.94 Sample (Sydney B. Moeur) 4.18 (582SiO2 7.10 Frank Free (gen'1) 7.10 Frank Free Cowboy 2.35 Frank Free Cowboy	44. (2) (Frank Free) 45. (3) 0.01 0. 46. (1) 0.01 47. (2) (Frank Free) 48. (Frank Free)
------------------------------------------------------------------------------------------------------------------------------------------------------------------------------------------------------------------------------------------------------------------------------------------------------------------------	-----------------------------------------------------------------------------------------------------

LAS - 2-65



*

STATE OF ARIZONA

DEPARTMENT OF MINERAL RESOURCES

MINERAL BUILDING, FAIRGROUNDS
PHOENIX, ARIZONA



December 2, 1960

MEMO

To: Al Stovall

STANDARD GROUP

Location: Il miles south of Casa Grande, (and a short distance east of the Silver Reef mine).

Property: 7 patented claims

Owner: J. A. Barnhard, 1912 W. Holly St., Phoenix. Phone AL 3-3683 Our files contain a report by Arthur Flagg. He did some sampling and lists his 21 samples, and he attaches sketches showing the location of most of them. They are cut samples and the assays range from a low of 0.75% Cu to a high of 5.35% Cu with an average of about $2\frac{1}{2}$ % (by visual scanning of the list). All the samples are in the upper workings of the mine.

Geo. Dillard told me he took a 50° (length) level sample which appeared to confirm the above average grade. He also took a dump sample which, as I recollect, ran around 2.5% Cu. He no doubt gave you firmer figures when you visited the mine with him recently. From what he told me I judge that if the dump and the material between the surface and the 100° level proves amenable to leaching a profitable small deal might be worked out here; as for the rest of the mine ???

*

Travis P. Lane

MEMO

December 2, 1960

STANDARD GROUP

Travis P. Lans

According to Ken Garard who made a recent examination of the property the owner is as follows:

J.A. Barnhard

1912 W. Holly

Phoenix

Phone 3-3683 253-3683

STATE OF ARIZONA

DEPARTMENT OF MINERAL RESOURCES

MINERAL BUILDING, FAIRGROUNDS
PHOENIX, ARIZONA



STANDARD GROUP

PINAL COUNTY SILVER REEF DIST.

May 4, 1960

To:

Frank P. Knight, Director

From:

Travis P. Lane, Field Engineer

Subject:

Weekly Report for week ending April 30, 1960

(G)

April 25 3 phone calls including Clausen re property, the Standard group of claims, east of his Silver Reef property.



h visitors including Walter and Nick Hughes of Mammoth re land regulations, also gold deposits. Also R.W. Gray and W. H. Black (415 Amherst Drive NE, Albuquerque) re claims east of the Silver Reef, also re the Anderson (Uraniumaire) uranium mine and others in the vicinity. They came into the office principally to run down the ownership of a group of patented claims east of the Silver Reef mine. By phone to the Bureau of Land Management the claims were identified as the Esperanza, Chicago, Cowboy, Crown Mill'site, St. Louis and Sunset owned by a Mr. Bernhard (?) of Salt Lake City.



STANDARD GROUP

PINAL COUNTY SILVER REEF DIST.

This property was referred to as "STANDARD COPPER" or "COPPER STANDARD" by party inquiring about property over phone.

5-9-60 - TRAVIS P. LANE

July 25, 1962 - Telephone call-FPK- R. W. Gray, 2815 Joe Sanchez Rd., S. W. (Re coal bibliography) Albuquerque, New Mexico.

*

STATUS OF DORMANT MINES

MINE NAME:	Si	ilver Bell Leases and Copper Stand Mine	
LOCATION:		ilver Bell District - Casa Grande District	
			•
OWNER AND,			
ADDRESS:	P	O. Box 769 Tucson, Arizona	
APPROXIMAT	TE PRO	DDUCTION (Year of 1945):	
	COPFI	ER 2,160,000 Lbs. LEAD	Lbs.
	ZINC	Lbs. (OTHER)	
CHECK THE	CHIE	F CAUSE OF YOUR DISCONTINUED PRODUCTION:	
		Easily available ore worked out. Increased costs, but have quantity similar to past grad Too close a margin to develop more ore.	de of ore.
(name each to get sta	n meta arted th a :	ready to mine please give your estimate of the amount al) that you could produce in one year (after allowing 6) if there were premiums above present market prices. Now premium, and amount at a high premium; such as: er at $22\frac{1}{2}$ ¢ plus 5¢ premium	00 days
Present	Pri	ce plus a 5¢ premium (2,500,000 lbs	S
		ce plus a 10¢ premium Per 3,500,000 lbs	S
If you do	not 1	have ore ready to mine please discuss the following:	
	(A)	Do you think a reasonable development program would pro a justified tonnage of commercial ore at above mine?	oduce
*		The above ore is ready to mine but development would unquestionably open up new areas or extend old ones	t
	(B)	With a premium price (guaranteed for one year) could yo carry out such a development program yourself? What premium?	ou
		A premium price for one year would be worthle most operators as regards devlopment. It woulthem that long to get underway and actually p in any volume. In our particular case we coul	d take roduce

quantity production within 60 days but the average

small mine is not in that condition with proven reserves. Premiums should be for minimum of three years.

(C)	If you could not do this yourself, would a quick drillin program by some government agency (at government expense be sufficient?						
(D)	Or would you prefer a loan plan similar to the arrangements during World War II?						

How about a combination plan in two stages such as follows?

- Stage 1: Government engineers review project and, if a little drilling appears to be justified and a preliminary key to the situation, such drilling program to be agreed upon by owner and government engineer, paid for by the government, but let by contract.
- Stage 2: If results of drilling (or without drilling) justify underground development and/or production equipment, same to be obtainable via a mortgage loan on property.

Please discuss the above: I have conducted exploration and development work in so far as I have been financially able and do have considerable ore blocked out ready to go. As an example, we have 200,000 tons to average 2.5% cu at Silver Bell and have 60,000 tons to average 3.0% cu at Copper Stand. Since this has been developed with our own resources, it is certainly reasonable to suppose that additional drilling and/or exploration would result in proving larger reserves. I feel that in the case of properties such as the ones I have, where the owner has definitely made large expenditures of time and money in development, a drilling program at government expense is not only justified but is indicated. On properties which are unproven as to ore, and on which the owners have done nothing but file intentions to hold all these years, any development or drilling should be done via mortgage on the property. In other words, help the operators who are really operating and SUGGESTIONS: have some accomplishments to their credit.

In the case of the ores we mention in this questionairre, you can readily see that a small amount of premium assistance would bring forth a great deal of copper. The reason is obvious - with marginal ore you simply have to receive enough price to cover production costs or you can't produce. Unfortunately the great amount of low grade we have proven at the moment (for a small operator) is just a little too low to produce at present prices. Since we have this much proven and blocked, I feel confident we could develop several times this amount of ore - IF - we had a market and guaranteed price.

DATE 8/8/50

SIGNATURE Mercusod & Owens

STANDARD GROUP

The Standard Group, consisting of seven patented claims, is in the Silver Reef mining district, Pinal County, Arizona, fourteen miles by road south of Casa Grande. The claims were located in the '90s and patented in 1902 under U. S. Mineral Survey No. 1698.

Approximately half the area covered by these claims lies along the eastern slope of a very rugged range of hills. Steep cliffs along this slope are a vonspicuous feature. The other half of the area covers the cliffs and crests westward. The claims flanking the range on the east are easily reached by a good road but those higher up can be reached only by steep trails. The claims on the higher elevations were not visited at this time.

The range is composed of late volcanics, considerably disturbed and more or less altered. The mineralization occurs along a slightly curving belt from the southwest to the northeast over a width varying from two feet to a maximum of over thirty feet. This belt roughly parallels the cliff base. There are three places where the mineralization can be traced on the surface for distances of about one hundred feet. The intervals between are covered by a heavy overburden of large boulders, talus and scant soil, which may cover other outcrops. The length of this EXE arc on the property is about four thousand feet. It continues to the north, beyond the limits of these claims at least five hundred feet.

The principal development work is on the Esperanza claim. These workings are easily reached by a good road. On the northern end of the Cow Boy Claim, which adjoins the Esperanza on the south, are other but less extensive workings, A and B on the claim map. There are neither buildings nor equipment on the claims.

A perpendicular shaft (C on the claim map) on the Esperanza claim, no doubt sunk as a working shaft, cannot be entered as the timbering consists of only a few very old sets near the top. From the notes of the U. S. Deputy Mineral Surveyor it is learned that the depth of this shaft is one hundred sixty-five feet. No mention is made of any lateral workings off this shaft. The shaft through which the property has been explored (D on the claim map) is two hundred and fifty feet deep, according to the survey notes. For the first one hundred feet the shaft is perpendicular. From the bottom of the perpendicular section the remaining one hundred and fifty feet is on an incline of fifty-six degrees to the west. New straight ladders have been installed recently in a portion (75 feet) of the perpendicular shaft. Some timbers are in place in the incline but there are so many bats in the incline that a lamp cannot be kept burning. The first twenty-five feet of the perpendicular shaft is without timbering of any sort. The top of the seventy-five foot section is reached through an adit from the south. The relation of these approaches is indicated on the attached mine plan.

In the field notes of the U. S. Mineral Survey 1698 it is stated that there is a crosscut of twenty-five feet to the east at two hundred feet, and two crosscuts off the bottom of the deep shaft. One of these is driven west for twenty-five feet; the other to the east for fifteen feet. A "sump 4 x 7 feet, twenty feet deep" at the fact of the north drift on the 100-ft level was not found. It is likely that this refers to a winze in the south drift which is now deeper than twenty-five feet.

The workings on the one hundred foot level consist of drifts, crosscuts, one raise and the winze mentioned above. The north drift is seventy-five feet in length. The south drift is one hundred sixteen feet. A crosscut is driven west from the top of the inclined portion of the shaft for forty-eight feet. Twelve feet beyond the shaft, in this crosscut, is a drift to the north for twenty feet. From the south drift a crosscut is driven west for thirty-three feet, beginning almost at the winze. Above the winze a short raise was begun!

 \star

Along the fracture zones in the andesitic country rock hydothermal alteration has taken place. These mineralized zones have not been fully explored as yet and the inter-relationships are not entirely clear. The copper deposited by the mineralizing solutions remains as a silicate, which is quite generally disseminated through these zones. To a limited extent concentrations on irregularly spaced, more or less open, fractures has taken place but such occurrences are neither abundant or especially important. Chalcocite was found very sparingly.

The two hundred fifty foot shaft followed a mineralized zone which was perpendicular, or nearly so, for the first one hundred feet. Below this point the shaft was changed to follow course of this zone. Throughout there is a small streak of high-grade ore, varying in width. The full width of mineralization varies between two and over thrity feet. Since no mineralization of any real consequence has been encountered in the north drift the inference is that the ore shoot has a definite rake to the south. The fact that the one-hundred sixty-five foot shaft was sunk to the south in the country rock lends much support to the belief that the deepest exploration indicates a southward trend to the ore zone.

The deputy mineral surveyor's notes describe crosscuts off the inclined portion of the shaft but no other workings are mentioned in this part of the shaft. No information is available concerning what was discovered in these crosscuts. If the assumption that the ore shoot rakes strongly to the south is true it is probable that these crosscuts did not show much pay pre.

Three samples, Nos. 371, 372 and 373 were taken on the one hundred foot level. No width is assigned to No. 373 as it does not represent a complete section of a mineralized zone. Nos. 371 and 372 were taken across the full width of mineralized ground as it crossed diagonally, by the south drift but is not a complete section of this zone.

On the twenty-five foot (adit) level two samples were taken in the west crosscut-adit. The first one No. 374 just under cover, over a width of five feet. The second, No. 375, was taken over 29 feet west from this sample. Both of these samples were cut on the north side of the adit.

Sample 369 was taken on the Cow Boy Claim. The most expensive work (A on the claim map) consists of an adit-crosscut running west some twenty feet where it connects with a shaft of about fifteen feet depth. The adit continues in its original direction for another twenty feet. From the bottom of the shaft a drive N 20 W has been driven about fifty feet. The sides of the shaft have been shot down somewhat and the ore broken has been piled just cutside the adit. It amounts to almost a carload. In the vicinity of the shaft there are numerous fractures only one of which appears to have any very definite relation to ore deposition. This is the fracture followed in the north drift, on a course N 20 W. Unlike other portions of the mineralized arc the ore zone on the Cow Boy dips east at from sixty to seventy degrees.

Above the shaft collar on the Cow Boy there is a well defined zone of copper mineralization running almost north, with seemingly perpendicular walls. On the east side there is a slight brecciation. On the west side the material is firmer with a rather uniform distribution of copper silicate.

Sample 364 was taken across three feet of one on a bench four or five feet above the collar of this fifteen foot shaft. This assayed 2.95% in copper. Some of this material has been broken and added to the pile of sorted one at the adit level below.

No road reaches this point on the Cow Boy claim but a road can be built very quickly and at little cost. The indications justify some additional work on this ore and it is believed that a limited exploratory program will disclose enough ore to warrant the necessary road work.

Sample 370 was taken across four feet of mineralized zone at the collar of an inclined shaft reported to be seventy-five feet deep which is off the Esperanza claim by about five hundred feet. It represents the most northerly point on the arc of mineralization previously referred to. This sample assayed 1.85% copper. Samples 369 and 370 represent the extreme points, north and south, on this four thousand foot zone length.

While there is no ore blocked out on the property it appears quite certain that there is some ore available of shipping quality. The margin of profit from such an operation can be increased materially by sorting. However, there is an economic limit to sorting operations. Though no tests have been made an inspection of the larger dump at the Esperanza suggests the possibility of screening this and shipping one, possibly two products.

All the cres, even the harder ones, in which copper minerals occur in a rather evenly disseminated condition are generally ouite porous. Such a condition is favorable to leaching. However, a large part of the copper content appears to be in the form of silicate which does not leach readily. The quantity of easily soluble copper can be determined by simple, inexpensive tests and such tests are recommended.

Coincident with any shipping operation, which would be undertaken in a small way probably at the beginning, some further exploratory work might be carried on. It is recommended that the inclined portion of the old Esperanza shaft be opened for inspection. This will not be much of a problem in all probability. Bulk sampling with screen tests on wide zones of mineralization is also recommended.

Respectfully submitted,

Consulting Engineer

Phoenix, Arizona May 18th, 1943. CLAUDE E. MCLEAN

ARIZONA TESTING LABORATORIES ANALYTICAL AND CONSULTING CHEMISTS ASSAYERS, MINING ENGINEERS

823 EAST VAN BUREN STREET

ASSAY CERTIFICATE

May 13, PHOENIX, ARIZONA

Mr. A. L. Flagg

Phoenix, Arisona

WE HAVE ASSAYED THE SAMPLES RECEIVED FROM YOU AND FIND THE RESULTS AS FOLLOWS:

GOLD FIGURED AT \$____

LAB. FORM	2	SILVER FI	GURED AT \$	PER	OUNCE.				
LAB. NO.	SAMPLE	GOLD		SILVER		PERCENTAGES			
		Oz. PER TON	VALUE	Oz. PER TON	VALUE	COPPER	LEAD		
47698	#369					2,95%	40		
47699	370					1.85			
47700	371					2.70			
47701	372					2.25			
47708	378			-		5,35			
47703	874					5.25			
47704	378					2,20		1110	ASSA
								CATE	E 10 12
								MCLE/	1 1
							1	EC. 31.	19
1	4							PIZONA,	11.3.

RESPECTFULLY SUBMITTED.

ARIZON TESTING LABORATORIES ASSAYER

CMARGES S

CLANDE E. MELEAN P.O. BOX 1986

Mr. A. L. Flagg

TELEPHONE 9-6278

ARIZONA TESTING LABORATORIES AMALYTICAL AND CONSULTING CHEMISTS ASSAYERS, MINING ENGINEERS

823 EAST VAN BUREN STREET

ASSAY CERTIFICATE

May 13, PHOENIX, ARIZONA

	hoening Ari		IVED FRO	- OM YOU ANI	FIND T	IE RESULTS	AS FOL	LOWS:	
		GOLD FIR	SURMO AT \$.	PER	OUNCE.				
LAB. FORM 2		SILVER FIG	BURKD AT \$.	Pan	OUNCE.				
LAB. NO.	SAMPLE	GOI	LD	SIL	/ER		PERC	ENTAGES	
		Oz. PER TON	VALUE	Oz. PER TON	VALUE	COPPER	LEAD		
47698	#369					2.95			
47699	370					1.89			
67700	871					2.70			
67701	378				-	3.25			
47798	378					5.35		-	
¥770\$	574	- 1				5.25			
47704	375					2,20		FID	ASS
				1				CATE	
	×							CLAUD	200

RESPECTFULLY SUBMITTED,

ARIZONA TESTING LABORATORIES ADSAYER

X

CLAUDE E. MCLEAN P. O. BOX 1888 TELEPHONE 3-6272

ARIZONA TESTING LABORATORIES

ANALYTICAL AND CONSULTING CHEMISTS
ASSAYERS, MINING ENGINEERS
823 EAST VAN BUREN STREET

ASSAY CERTIFICATE

PHOENIX.	ARIZONA	May 229.	194_3
1 110 -11111	/ · · · · · · · · · · · · · · · · · · ·		

Mr. A. L. Flagg

LAB. FORM 2

Phoenix, Arizona

WE HAVE ASSAYED THE SAMPLES RECEIVED FROM YOU AND FIND THE RESULTS AS FOLLOWS:

GOLD FIGURED AT \$_____ PER OUNCE.

SILVER FIGURED AT \$_____ PER OUNCE.

LAB. NO.	SAMPLE	GO	GOLD		SILVER		PERCENTAGES		
LAB. NO.	SAMPLE	Oz. PER TON	VALUE	Oz. PER TON	VALUE	COPPER	LEAD		
47818	#376					2.82%			
7819	377					1.82			
17820	37 8					1.52			
17821	3 79					2,58			
17822	380		***************************************			2,62			
17823	381					2.35			
17824	382					1.52			
17825	383					2.02			
7826	384					1.85			
17827	385	STIP!	DASO			3.05			
7828	386	AS JOA	TE E			3.35			
7829	387	I E CLAN	DE E. Z			0.75			
7830	388	J Nel	1			0.92		1	

CMARGES \$ 13.00

SPECTFULLY SUBMITTED.

ARIZONA TESTING LABORATORIES

Claude E. McLean

ASSAYER

CLAUDE E. MCLEAN P. O. BOX 1888

TELEPHONE 3-6272

ARIZONA TESTING LABORATORIES
ANALYTICAL AND CONSULTING CHEMISTS
ASSAYERS, MINING ENGINEERS 823 EAST VAN BUREN STREET

ASSAY CERTIFICATE

PHOENIX, ARIZONA 197 29. 1943

Mr. A. L. Fleed

Phoenix, Arizona

WE HAVE ASSAYED THE SAMPLES RECEIVED FROM YOU AND FIND THE RESULTS AS FOLLOWS:

GOLD FIGURED AT \$. _ PER OUNCE.

LAB. FORM 2	2	SILVER FIGU	RED AT \$	FER	OUNCE.				
LAB. NO.	SAMPLE	GOLD)	SILV	/ER	1	PERCE	NTAGES	
		OZ PERTON!	VALUE	OZ IFR TON	VALUE	COPPER	LEAD		
47818	#376					9.82%			
47819	377					1.82			
47820	375					1.52			
47021	<u> 3</u> r. 9					2.58			ļ.
47622	 		e0 m n =	! !-		8.62	300 9 9300		
47323	3:31	3	*******		Name of the same	12.00			
47924	392		** ** *** ***		CONT. ACT. OF THE	1.52			
47825	333			(2.02			
47326	7.54			1	was to the second	1.35			
47:327			63			3.05			
47828	30 <u>6</u>		·			5.35			
47829	387	1/3	، باداد			0,75			
47330	338		<u> </u>		and the second second second second second second	0.92		i L	
		1	1	// 550					

CHARGES \$ 13.00

RESPECTFULLY SUBMITTED.

X

TELEPHONE 3-6272

ARIZONA TESTING LABORATORIES ANALYTICAL AND CONSULTING CHEMISTS ASSAYERS, MINING ENGINEERS

823 EAST VAN BUREN STREET

ASSAY CERTIFICATE

ASSAT	PHOENIX,	ARIZONA	May 29.	194.3
Mr. A. L. Flagg				
Phoenix, Arizona	-			
WE HAVE ASSAYED THE SAMPLES RECEIVED	FROM YOU AND FIND	THE RESULTS	AS FOLLOWS:	
GOLD FIGURED A	T \$ PER OUNCE.			
LAB FORM 2	T C DER OUNCE			

LAB. NO.	SAMPLE	GO	LD	SILV	'ER		PERCE	ENTAGES	
EAB. NO.	J 22	Oz. PER TON	VALUE	Oz. PER TON	VALUE	COPPER	LEAD		
47931	#389					2.32%			
								TAFN	1
	Extra char	ge for prep	nring	large se	mples	\$6.0 0 .			

RESPECTFULLY SUBMITTED.

Claude E. McLean

7.00 CHARGES \$_

PINAL COUNTY SILVER REEF MOUNTAINS

Cowboy Claim

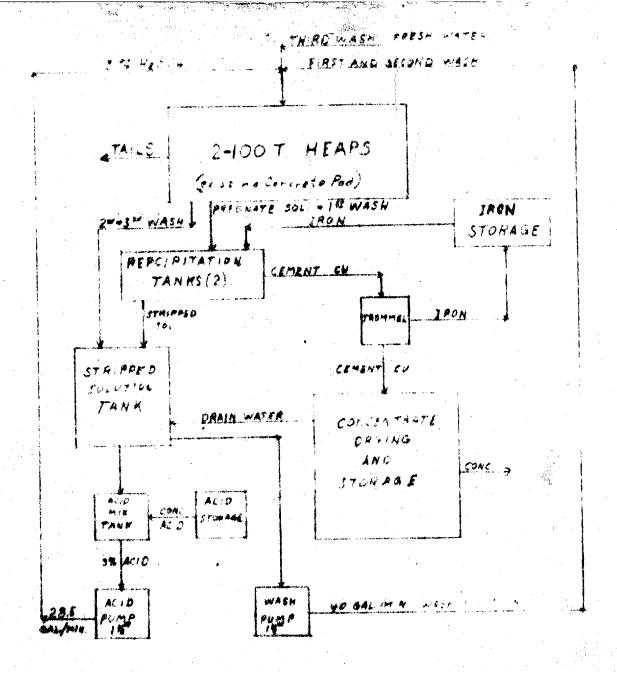
COMPOSITE GROUP OF ASSAYS

Ag. Oz.

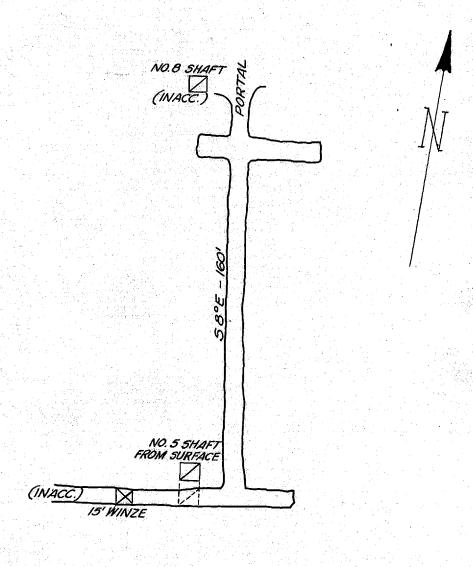
Au. Oz. Cu

		wais	Security Services and Security	michigina, anjumbirator migazit	Missial-App	tenaparisten	atherent chartery and the	and the second second
1.	:		2.03	0.02	9.24	Below Cliff on Cowboy Claim	3 9	
2.			0.80	0.01	6.75		* *	
	(1)				7.10	7 7	ŧŧ	
	(2)				2.35	The state of the s	**	
	(1)	**			3.00		ŷ f	
	(2)				5.96		9.1	
	(3)		·		2.02		44	
	(41404)				3.05		. F Y	
	(6)				5.50		17	
	(7)				13.30		nto ft	•
	(2)				4.25		71 11	
	(3)				3.84		8.4	,
l &	(3)				3,00	ore brre		
							ration	Claim
						statistics.	, clara, ol	A RATE TIES
10	(1)				1.15		6 ic	
	. (2)						91	
						45 Ft Between shaft & Y	62	
	(3)		i .			At Esperanza Shaft	11	
-	(4)					Crosscut W of Y	**	
	, (5)					Cut in Capping E of Y	*·8	
	(44333)				1.25			
19.	. (2)				4.30	Roof of drift-shaft at Y		
- 4	***					(see No. 2 above	y e	
	(3)				0.35	Ø 47 →=		
	. (4)	**				Face of cut 30' above shaft	11	
	. (371 F1				2.70		4.	
	. (372 F1				2.25		.98	
	, (373 F1				5.35		· g :†	
	. (274 Fl					let Section of crosscut W of Y	**	
	, (375 Fl	agg)			2.20		# 5	
	(44335)					Face above Esperanza Shaft	1.28	
28.	*				9.12	Assay from International Smelter	9.8	
29.	. (1)				3.32	Gen'l Cut 30' above shaft	53	
30.	(4)				2.02	Low grade Dump Esperanza	\$77	
31.	. (5)				3.31	Back 20' of crosscut W of Y	49	
32.	(6)				3.57	15 * Face of " " Y	tr.To	
33.	. (7)				1.35	Dump of Millsite Claim 300' E.		
	(8)				2.42		**	
	(1)				1.94		**	
	(2)				4.18	. •		
	(91772)				6,75	· · · · · · · · · · · · · · · · · · ·		
	(41404)		-		1.50	- Wer		
	(6)				2.40		a Sha	êt.
	(A)				1.95		m surphysic.	- # # ·
	(B)				7.70			
	(1) Lar	an (Work	n'r Fran'		6.53			
	(2) Sma		tt)		2.10			
43.	4.5	4.4	,,					
73.	•				3.00			

			oz. Ag.	Au. Oz.	Cu	
44.	(2)	(Frank	Free)		5,96	"High grade" Esperanza
45.	(3)	7.5	4 4		2.02	Low grade "
46.	(1)		0.01	0.15	1.94	Sample (Sydney B. Moeur)
47.	(2)		0.01	0.39	4.18	(5828102 " " "
48.		(Frank	Free)		7.10	Frank Free (gen'1)
49.		(Frank	Free)		2.35	Frank Free Cowboy



FLOWSHEET 100 Ton/DAY HEAP LEACH PLANT
STANDARD MINE



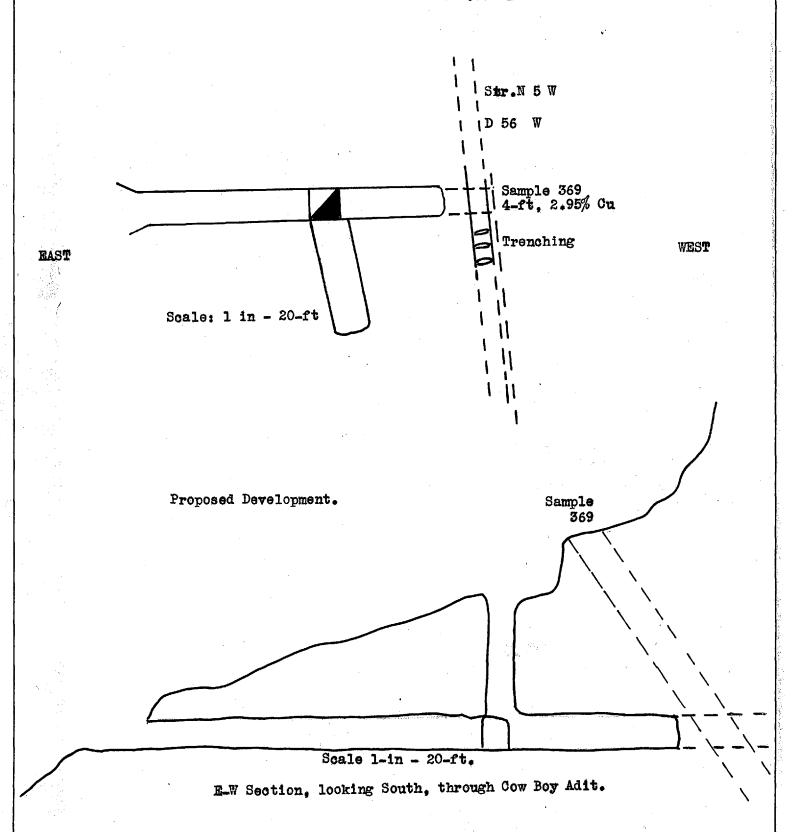
0 40' 80


SKETCH MAP-OLD STANDARD COPPER MINE PINAL CO, ARIZ.


14030

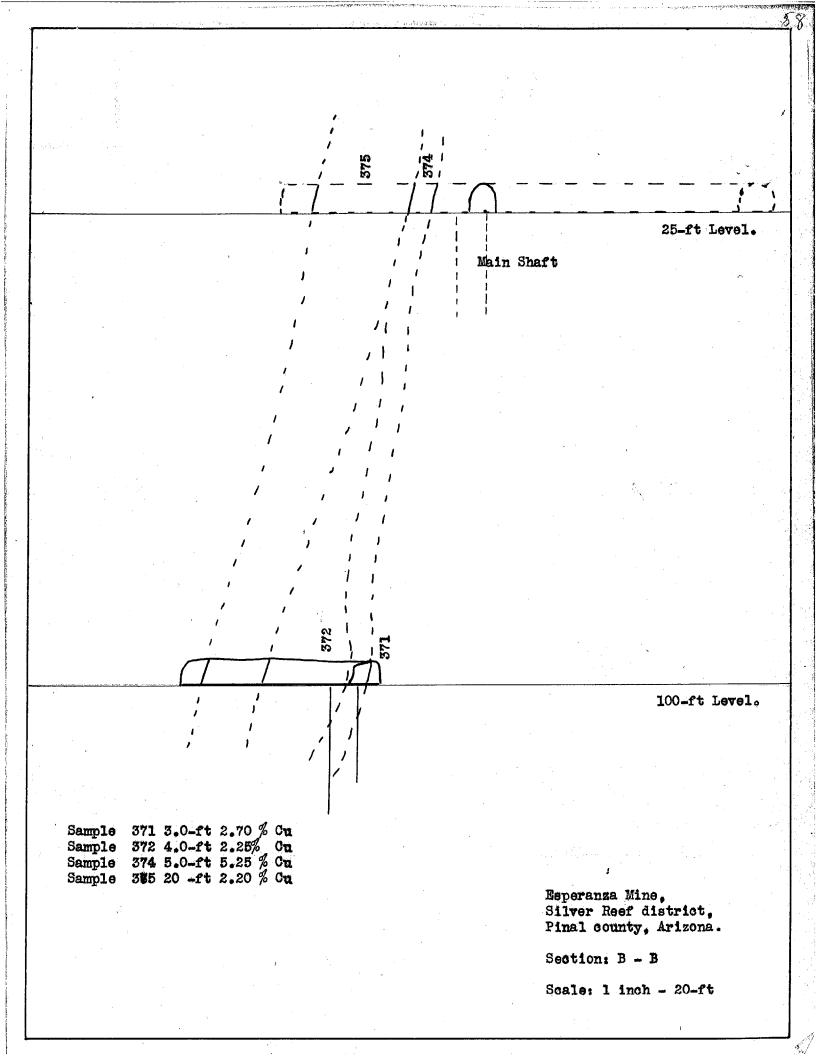
STANDARD GROUP Silver Reef district, Pinal county, Arizona.

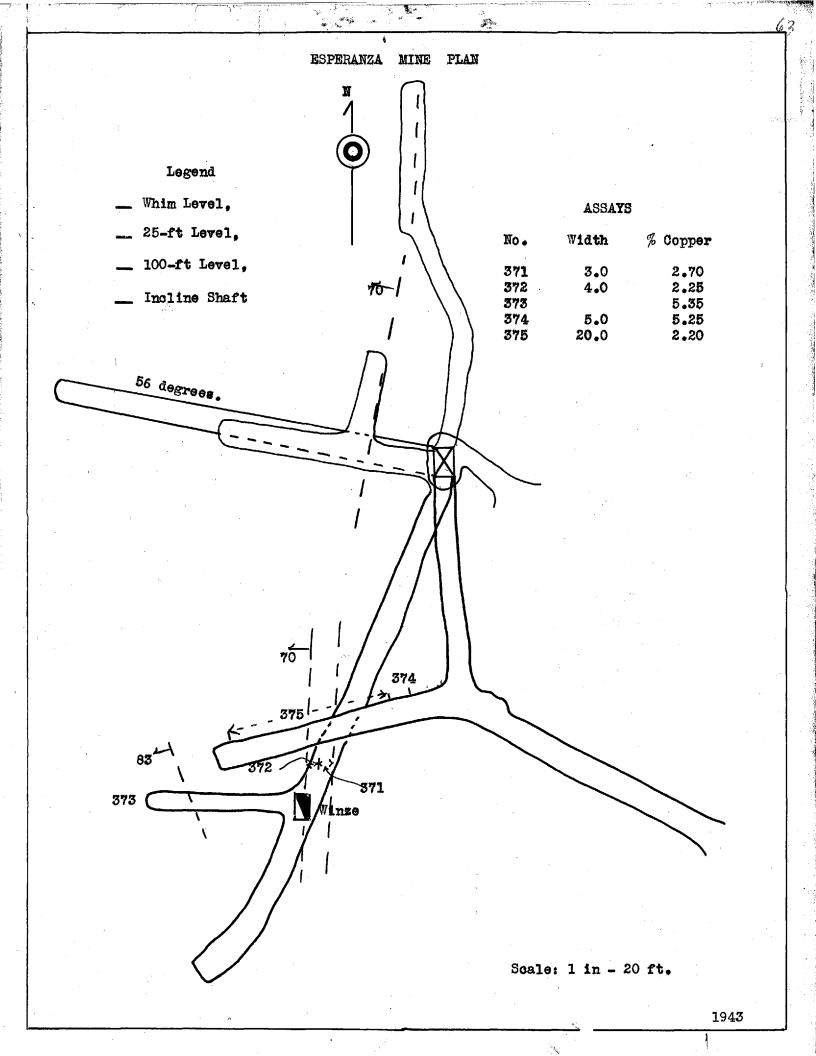
COW BOY WORKINGS.

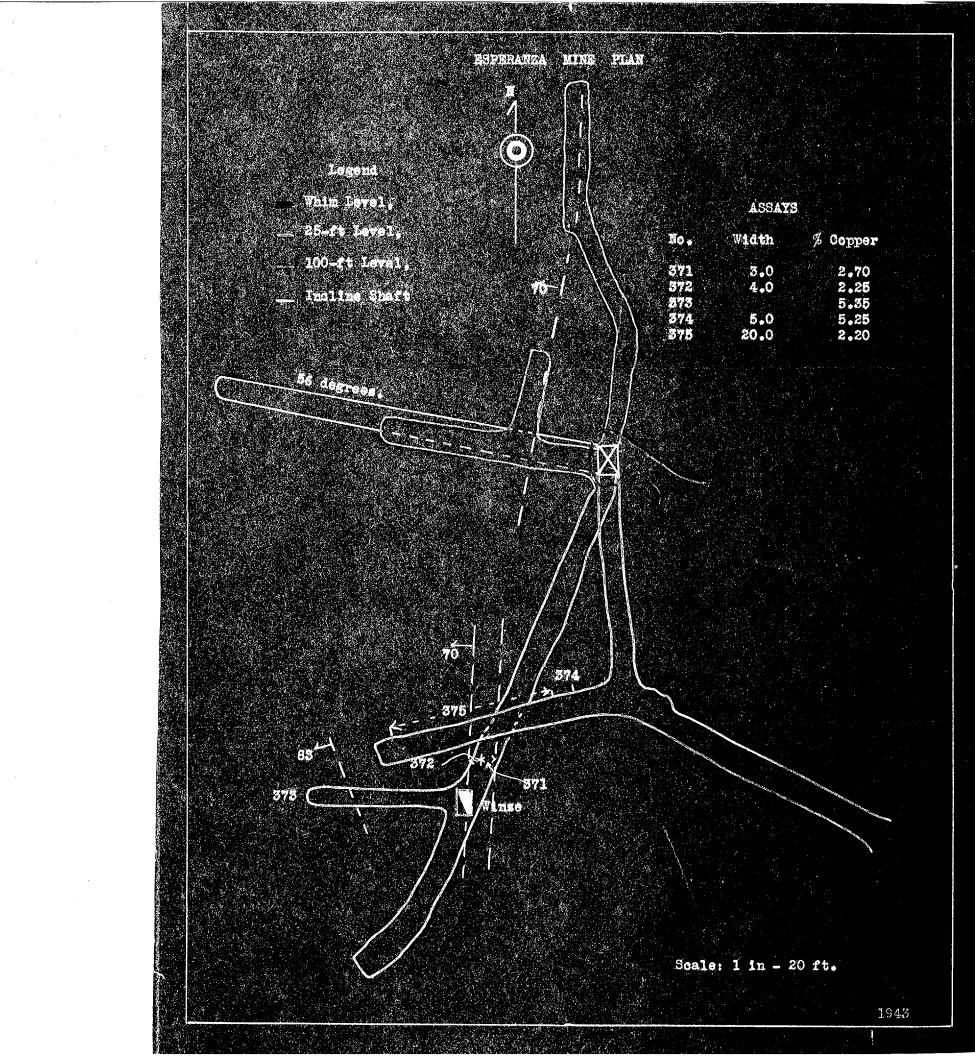




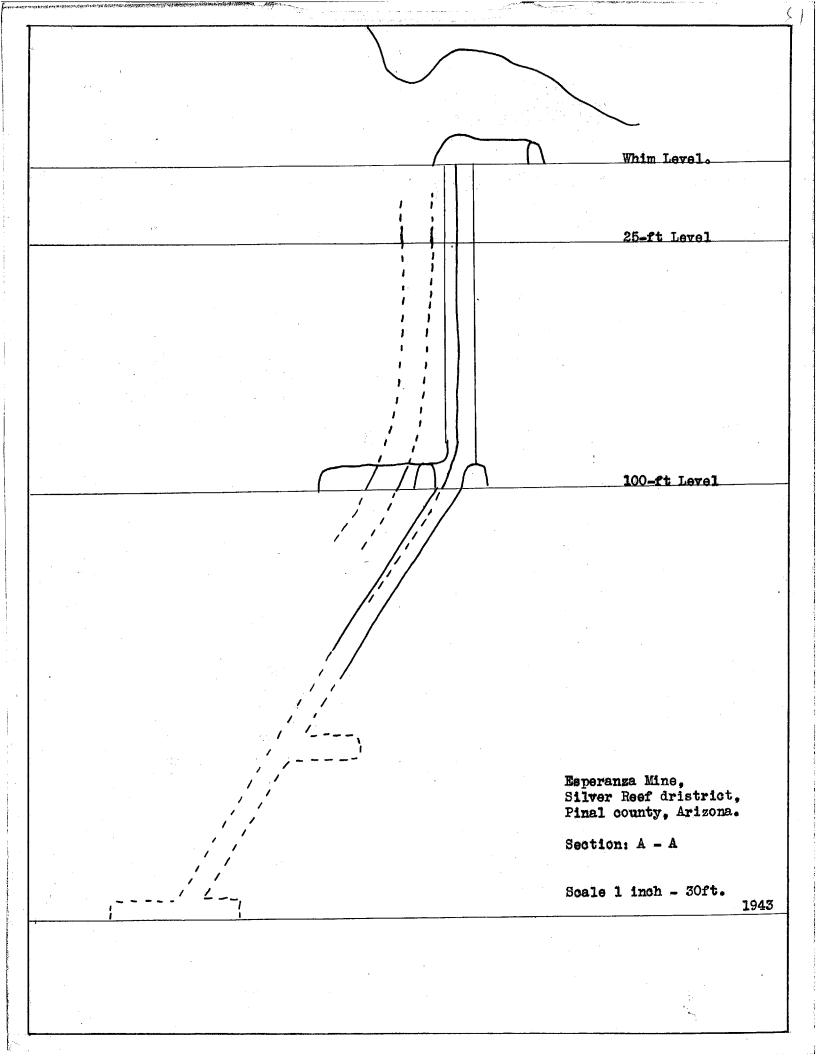


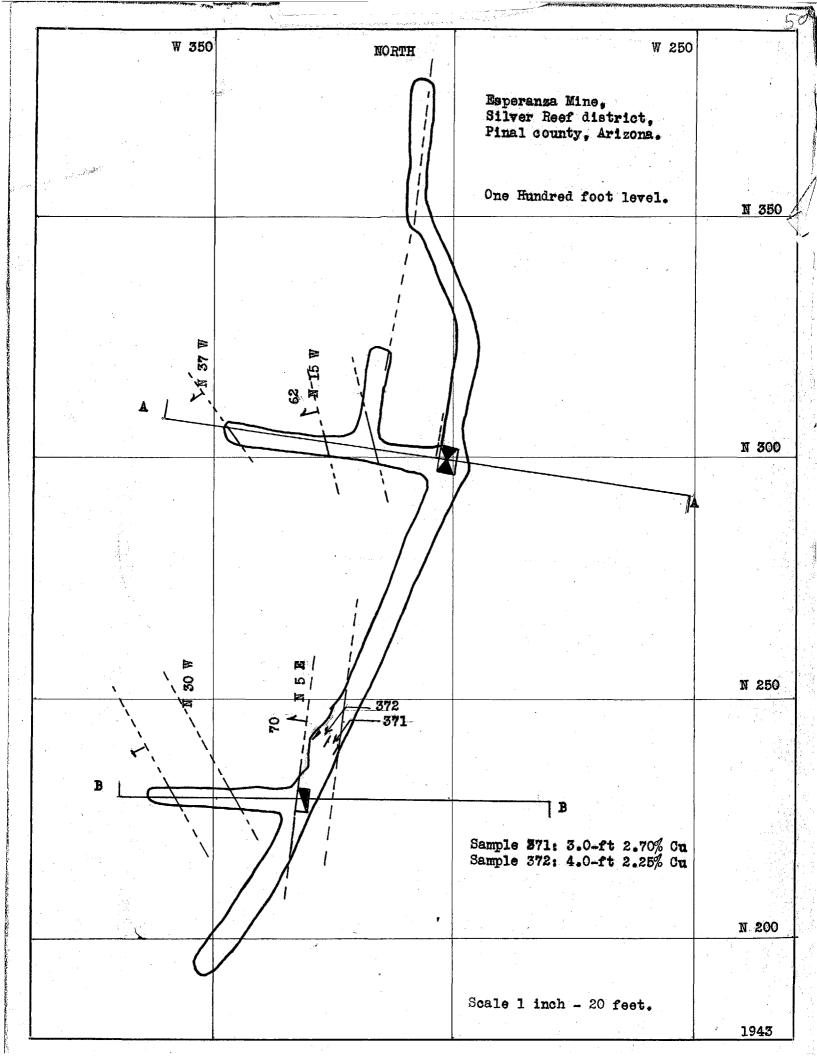






			``
	W 250	W 300 North	W 350
	Esperanza Mine, Silver Reef district, Pinal county, Arizona.		
	Pinal county, Arizona.		
N 350	Twenty-five foot level.		
•	:	er Grander (1997) Grander (1997)	
и 30			A [
A			
		1	
W O		N 10 W 375	
N 25		34.2	
	В		В
	Sample 374: 5.0-ft 5.25% Cu Sample 375: 20 -ft 2.20% Cu		
n 200	Sample 375: 20 -ft 2.20% Cu		
1943	Scale: 1 inch - 20-ft		





. W 350	W 300 NORTH	W 250	
		Esperanza Mine, Silver Reef district, Pinal county, Arizona	
		Whim Level.	n 350
	N 60m \		
A	37 <u>6</u>		и 300
			J.A.
			n 250
3			
		Sample 376: 4.0-ft 2.83% Cm.	N 200
		Scale: 1 inch - 20 feet	

. ₩ 350	NORTH /	W 250	
		Esperanza Mine, Silver Reef district, Pinal county, Arizona.	
		One Hundred foot level.	N 350
W 78	·		
A	F 259		
		1	и 300
	1//		
, \ 8	ic		N 250
, ,	2 372 571		
	J J		
, s c/		3	
	``7]/		
`		Sample 571: 3.0-ft 2.70% Cu Sample 572: 4.0-ft 2.25% Gu	
	f/f .		2T 1200
			N 200
·			
		Scale 1 inch - 20 feet.	1945
	SOME THE PROPERTY OF THE PROPERTY OF THE PROPERTY OF THE PARTY OF THE		

,

	; ,			
		W 350	NORTH	₩ 250
				Esperanza Mine, Silver Reef district, Pinal county, Arizona.
		₩		One Hundred foot level.
		* [] * * * * * * * * * * * * * * * * *	SS TS W	
-				7)
			372 372 371	N 2
			<i>]</i>	Sample 271: 3.0-ft 2.70% Cu Sample 372: 4.0-ft 2.25% Cu N 2
	•			Scale 1 inch - 20 feet.

